### **REPUBLIC OF PANAMA**

### **Environmental Impact**

Study Category II: "Dredging and Waste Disposal Project on Telfers Area, Corregimiento of Cristobal, District and Province of Colon"



# *January* **2014**

Addressed to:

National Environment Authority (ANAM)

**Presented by:** 

PANAMA NG POWER, S.A.

Legal Representative: JOSE DAPELO BENITEZ Passport: C488000; Telephones: +507 394-7660 / +507 394-7661 Fax +507 394-5600 E-Mail:

jfabrega@Inggrouppanama.com

Prepared by:



Registry N°: DIEORA-IRC-

013-2013

Telephone: (507) 395-

4335

Tele Fax: (507) 395-4336 Cellphone: (507) 6540-

2344 E-mail:

sermulsa@cableonda.net

Panama City, Republic of Panama , January 2014

### **Content Index**

Figures	6
2.0 EXECUTIVE SUMMARY	7
2.1 General Data Of The Company	
The project 2.2Descripcion; area to develop, approximate budget	7.
2.3 Summary of the characteristics of the areas of influence of the Project	
The most relevant 2.4Informacion on critical environmental problems generated by the project	
2.5Breve description of the positive and negative impacts generated by the project	13
2.6Descripcion of mitigation measures, monitoring, surveillance and control provided for in r	espect of each
type of	
2.7. Description of the citizen participation plan	17.
2.8. Sources of information used	21
3.0 INTRODUCTION	22
3.1 Scope, objectives and methodology of the study presented	
3.2. Categorization: Justification of the category of the EsIA in function of the environmental	
	-
4.0 GENERAL INFORMATION	
4.1 The Promoter	
4.2 Peace and issued by the Department of Finance of ANAM	28
5.0 PROJECT DESCRIPTION	28
5.1. Objective of the project, work or activity	
5.2. Geographical location including map in scale 1:50.000 and UTM coordinates or geograph	
from the project	
5.3. Legislation, standards, techniques and instruments of environmental management and its	
with the project, work or activity.	
5.4. Description of the phases of the project, work or activity	
5.4.1	
5.4.2	
5.4.3	
5.4.4. Abandonment	
5.4.5. Schedule and run time of the dredging and waste disposal	
5.5. To develop infrastructure and equipment to use	40
5.6.1. Needs of basic services (water, energy, sewage, roads, public transport, other)	and operation.
5.6.2. Labor (during construction and operation), direct and indirect employment generated	
5.7. Handling and disposal of waste at all stages	
5.7.1 mainting and disposal of waste at all stages	
5.7.2.Liquid	
5.7.3.Gaseous	
5.7.4.Hazardous	
5.8 Consistent with the Land Use Plan	
6. Description of the Physical Environment	
6.1. 48 regional geologic 6.1.1 local geological units	
6.2. Geomorphology	
6.3 Soil characterization	
6.3.1 Description of the use of the ground	
6.3.2 Demarcation of the property	
6.3.3 Capacity of use and fitness	



### Panama City, Republic of Panama , January 2014

53 6.4 Topography		
6.4.1 Topographic Map	53	
6.5 Climate	53	
6.6 HYDROLOGY		
6.6.1 Quality of surface waters		
6.6.1. a. Flow rates (maximum, minimum and average annual)		
6.6.1. b. 59 tidal currents and		
6.6.2 Groundwater		
6.6.2. a. Characterization of Aquifer		
6.7 Air Quality		
6.7.1 Noise		
6.7.2 Smells		
6.8. Background information on the vulnerability to natural hazards in the area.		
6.9. Identification of flood-prone sites		
6.10. Identification of the sites prone to erosion and slippage.	73	
7. Description of the biological environment	7.1	1
7.1 Characteristics of the flora		
7.1.1 Characterization of plant, forest inventory (apply forestry techniques recognized by ANAM)		
7.1.1 Characterization of plant, forest inventory (apply forestly techniques recognized by ANAW) 7.1.2 Inventory of exotic species, threatened, endemic and in danger of extinction		
7.1.2 Inventory of exotic species, threatened, endefine and in danger of extriction		
7.1.3 Map of vegetation cover and failed use off a scale of 1.20.000		
7.2 Characteristics of the Fauna		
88 7.3 Fragile Ecosystems	00	
7.3.1 representativity of the ecosystems	90	Page
7.5.1 representativity of the ecosystems	69	3
8. Description OF THE SOCIO-ECONOMIC ENVIRONMENT	89	
8.1 Current land use in neighboring sites	89	
8.2 Characteristics of the Population (Cultural and Educational Level)	89	
8.2.1. Indexes demographic, social and economic	91.	
8.2.2. Index of employment and other similar to provide relevant information on the quality of life of	f the 94	affected communities
Demographics, social and economic	100	ı
8.2.3 Index of mortality and morbidity	101	
8.2.4 Labor Occupation	1 Index	
8.2.5 Equipment, services, infrastructure and economic activities	101	
8.3 local perceptions about the project, work or activity (through the Citizen Participation Plan)	104	
8.4 Historical Sites, Archaeological and Cultural declared	106	ı
106 8.5Descripcion Landscape		
9.0 IDENTIFICATION OF SPECIFIC ENVIRONMENTAL AND SOCIAL IMPACTS	104	,
9.1 Analysis of the Environmental Situation (Baseline) in comparison with the expected environmental Situation (Baseline) in comparison (Baseline) in comparis		
transformations.		
9.2. Identification of specific environmental impacts, their character, degree of disturbance, environmental impacts, their character.		
importance, risk of occurrence, extent of the area, duration and reversibility between other		
9.3. Methodologies used in function of: (a) the nature of the action undertaken, (b) the environmenta		
variables affected; and (c) the environmental characteristics of the area of influence involved		
9.4. Analysis of the social and economic impacts to the community produced by the Project		
9.4. Analysis of the social and economic impacts to the community produced by the Project	131	
10. Environmental Management Plan (EMP)		
10.1. Description of mitigation measures specific to each		
10.2. Responsible for the implementation of the measures		
10.3 Monitoring	144	
10.4 Implementation Schedule		
10.5 Citizen Participation Plan	148	



Page

Panama City, Republic of Panama , January 2014

10.6 Risk Prevention Plan
10.7 Rescue Plan and relocation of Fauna and Flora
10.8 Environmental Education Plan 154 10.9 Contingency Plan 156
10.10. Environmental Recovery Plan
10.11 Cost of
11. Economic adjustment BY SOCIAL AND ENVIRONMENTAL EXTERNALITIES AND COST- BENEFIT ANALYSIS END
11.1monetary valuation of the environmental impact
11.2. Monetary valuation of the social externalities
11.3. 170 calculations of the VAN.
12. Team of professionals and functions
12.1
13. Conclusions and recommendations
15. Annexes
1. The company's general promoter of the project. Photocopy of the identity card/passport of the legal representative (notarized). Certificate of good standing and dignitary of the original company in the public registry. Writing of the Company.
2. The regional project location maps, topographic and vegetation cover
3. Analysis of tidal currents and waves Lemon Bay
4. Lease and Investment, Resolutions Cabinet No. 2, of 19 January 2010.
5. Surveys
6. Lab Results
<ul><li>7. Photos of the project area</li><li>8. Notarized signatures of the Professionals</li></ul>
o. Notarized signatures of the Professionals
Tables
Table 2.5-1: Possible negative impacts
Table 25.3-1: Legislation and technical and environmental standards that regulate the Sector and the project, work or activity
Table 0.2-1 activities or actions of the project and duration in the Construction Stage
Table 5.4.5-1: Schedule of Implementation of the Project
Table 56-1:environmental components that govern the environment
Table 67.2-1: Percentages of granulometric fractions obtained from sediment samples collected in the area of dredging
Table 77.2-2: Percentages of granulometric fractions reported for the disposal site for dredged material 80
Table 87.2-3: Percentages of organic matter obtained in the samples collected in the area of dredging 82
Table 97.2-4: Percentages of organic matter reported to the disposal site material
Table 107.2-5: Agencies reported for the dredging area
Table 117.2-6 Area of the disposal of dredged material
Table 127.2-7 fish species reported for the dredging area

E-Mail: sermulsa @cableonda.net

Page 5

Panama City, Republic of Panama , January 2014

Table 137.2-8: fish species reported for the disposal site for dredged material
Table 8.2-114: Population of the Province of Colón: Censuses of 2000 and 2010
Table 158.2-2: Houses and people, according to the type of housing in the Corregimiento of Christopher 91.
Table168.2.1-1: Index of masculinity: 2000 and 2010
Table 178.2.1-2: Birth rates and mortality of the city of Columbus: 2006-2010
Table 188.2.1-3: Surface and population density
Table 19 8.2.2-1: 94 Work Indicators
Table 208.2.2-2: Social and Economic Indicators: Census 2010
Table 218.2.2-3: Land Area, Population and Density of the population of the Republic according to province, district and township: Census 2010
Table 228.2.5-1: sanitation coverage in the Province and Districts of Colon
Table 238.3-1: Years of residence of the respondents
Table 248.3-2: main occupations of the inhabitants of the district of Cristobal
Table 259.2-1: Identification and description of potential impacts
Table 269.2-2: Criteria for Evaluation of impacts
Table 279.2-3: Potential Sources of IMPACT CONSTRUCTION PHASE
Table 289.2-4: Potential Sources of Impact
Table 299.2-5: Identification and description of potential environmental impacts
Table 309.2-6 Physical Environment: Qualification of Environmental Impacts according to item 123 Affected
Table 319.2-7 Biological Environment: Rating of environmental impacts according to item 124 Affected
Table 329.2-8 Socioeconomic Environment: Rating of environmental impacts according to item 125 Affected
Table 339.2-9: Impacts of positive significance
Table 349.2-10: the Negative Impacts of moderate importance
Table 359.2-11: the Negative Impacts of Minor Importance
Table 369.2-12: the Negative Impacts of importance not significant
Table 379.3-1: Ranking of
Table 3810.1-1: Mitigation Measures, stage of construction
Table 3910.1-2: Stage of Operation
4010.3-1 table:
Table4110.3-2: Monitoring Plan. First Year
Table 4210.4-1: Schedule of Implementation
Table 4310.5-1: Citizen Participation Plan
Table4412.1.2. Record number of



### Panama City, Republic of Panama , January 2014

Figure 1.7-1: Actors involved in the study	
Figure 24-1: Location of the dredging area and waste disposal	26
Figure 36.6-1: path of the current	61
Figure 46.6-2: frequency histograms of intensity and direction of the currents	61
Figure 5.6-3: frequency histograms of intensity and direction of the currents	62
Figure 66.6-4: surface currents modeled in the disposal site. (Araúz, 2013)	63.
Figure 76.6-5: Annual Cycle of significant height in the Virtual buoy and Panama, Colo	n 64
Figure86.6-6: Rosa of Swell Direction in Point Grid BV Wave Watch III	65
Figure 96.6-7: Rosa of Swell Direction in the buoy Panama-Colon	65
Figure: Average106.6-8 significant wave height (modeled)	66
Figure: Average116.6-9 significant wave height (modeled) (Dec, Jan, Feb) local	67
126.6-10: Modeling figure from the pen of sediments. Dredging Area	70
Figure 11: Modeling 136.6. from the pen of sediments.	71 Disposal Area

Page

6



Panama City, Republic of Panama, January 2014

### 2.0 EXECUTIVE SUMMARY

### 2.1 General Data Of The Company

The project sponsor is **PANAMA NG POWER, S.A.,** whose legal representative is **JOSE DAPELO BENITES,** with passport No. C488000. The company is written in the Public Registry of Panama in 674296, 1643967 Document tab.

A) Contact Person: Mr. Julio Fabrega

B) Telephone: +507 394-7660 / +507 394-7661, Fax +507 394-5600.

C) Email Address: <u>jfabreqa@lnqqrouppanama.com</u>

E) SERMUL: Management Consultant, S.A., Registration:-013-2013-IRC DIEORA

### 2.2 Description of the project; approximate budget to be developed

The project is made up of two areas located in the marine area of the Caribbean Sea, a site of dredging and disposal. The dredging site occupies approximately 295,839.53 m<sup>2</sup> (38.95 hectares) and the provision about 225 hectares, for a total of 254.58 hectares of the project area. On these sites, will be carried out all of the planned activities, both for the construction phase to the operation phase.

Panama City, Republic of Panama, January 2014

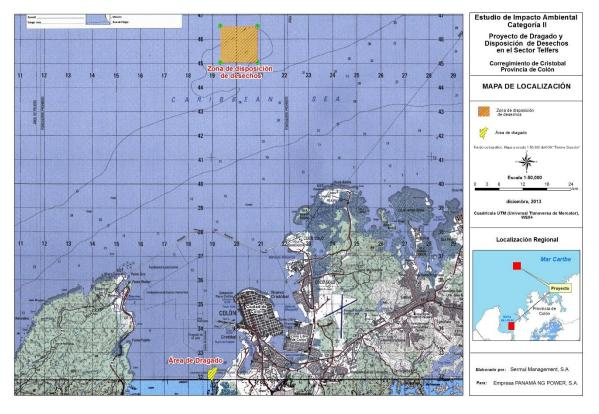


Figure 1.2-1: Project Location

The dredging project will be extracted materials currently sedimented, and permanent dredging or maintenance that will extract the re-sedimented after the dredged materials.

The dredging will be carried out through the use of drag hopper dredgers Cutter Suction Dredges, and barges Split.

Hopper dredges by drag consist in a boat with a system of pumps and hoppers where to download the dredged material: This type of dredger removes the material , using dredges, sucks and pumps using a centrifugal pump and deposits within the dredger in hoppers, to finally download it in the areas of provision on land or sea.

It also includes measures that must be met prior to the start of work:

SERMUL
MANAGEMENT, S.A.
SERVICIOS MÚLTIPLES

" Environmental Impact Study (Category II): " Dredging and waste disposal Project on Telfers Area, Township of Cristóbal, district and province of Colón"

Panama City, Republic of Panama, January 2014

Environmental measures for the phase before Dredging

Environmental measures for the phase of dredging.

The project is located with the following coordinates in UTM:

Point 1: 0619319E/1045043N;

Point 2: 0620864E/1045043;

Point 3:0620864E/1046553;

Point 4: 0619319E/1046553N.

In the planning stage, perform a variety of activities, among which we can mention: Collection of existing information, the conduct of preliminary field studies and final designs, studies of current capacity and feasibility of drinking water systems, sanitary

service, electrical service and communications, preparation of the Environmental Impact

Study and its approval, obtaining all permits with the corresponding authorities.

It is not considered stage of abandonment in this project, however, once the construction

phase will leave the place totally clear of debris and completely clean.

The project will be developed in two activities: dredging and disposal of material.

According to what is established in the lease and investment, the implementation of the

project will be carried out according to the schedule attached.

In the **implementation phase** will require the following staff (skilled and unskilled):

Civil Engineer with specialization in health care, Civil Engineer, inspectors,

Administrative Staff (Manager, secretary, etc.), Foreman.

The area where the activity of dredging and disposal corresponds to an area where there

are already established companies with operations similar to the project.

Avenida Ricardo J. Alfaro, Century Tower Building, Floor 2, Office 201 Tel: (507) 395-4335; Fax: (507) 395-4336; Cel.: 6540-2344 E-Mail: sermulsa @cableonda.net

Page

10

province of Colón"

Panama City, Republic of Panama, January 2014

The estimated investment of the work is of B/. 20, 000,000.00 (20 million with 00/100

balboas)

Summary of the characteristics of the areas of influence of the 2.3

project.

**SERMUL** 

MANAGEMENT, S.A.

The stratigraphy of the area of the development of the project, in the top<sup>1</sup>, is

characterized by non-consolidated sediments, filled with sand and corals. Underlying in

addition, formations of lacustrine sediments <sup>2</sup> (sediments Holocenos), made up mainly of

silty sand, silt and organic clays.

The soil has a use similar to the project operations such as Atlantic Pacific, S.A. (APSA)

in the storage of fuel from the Atlantic Coast and the PETROPORT with the storage of

Liquefied Petroleum Gas which are neighbors of the area selected in the Telfers Island.

We also develop activities of the authority of the Panama Canal and Panama Ports

Company.

The agrological capacity in the area of the project, corresponds to soils of class V, VI and

VII (according to the classification of the Soil Conservation Service of USA). The project

area has traditionally been used for activities related to the adjacent port facilities and

distribution of liquefied gas.

The climate that is presented in the study area, is determined by the influence of the

oceanic masses, mainly in this case, the Caribbean Sea. The high humidity is an example

of this, determining the properties of temperature of the air masses circulating between

Geological Map, Republic of Panama, Ministry of Trade and Industry, Mineral Resources, 1991

Geologic Map of the Panama Canal and Vicinity, Republic of Panama, 1980

Avenida Ricardo J. Alfaro, Century Tower Building, Floor 2, Office 201 Tel: (507) 395-4335; Fax: (507) 395-4336; Cel.: 6540-2344 E-Mail: sermulsa @cableonda.net

**MANAGEMENT, S.A.** 

**SERMUL** 

Panama City, Republic of Panama, January 2014

the oceans. According to the Köppen classification system, of the three (3) Climatic zones that exist in the Canal Watershed in the project area is considered to be tropical wet

climate (AWI), which is characterized by a higher average annual rainfall of 2.500 mm, a

summer of three (3) months and an average annual temperature between 24° C and 26°

C.

The meteorological features of the area of influence of the project, described for the

elements: temperature, precipitation, and wind. This information is useful for establishing

basic conditions for the design, construction and operation of the project must have.

The average annual temperature registered is of 26.88° C (80.4° F), with an absolute

minimum temperature that goes up to 18.88° C (66° F) between the months of November

and December, and an absolute maximum temperature reaching 35° C (95°F), registered

in the months of May and October. However, the minimum and maximum averages for

the year are located at 24.55° C (76.2° F) and 29.33°C (84.8° F), respectively, which

shows a thermal gradient averaged approximately  $\pm 2.4$  °C.

In general, the rainy season is beginning in the month of April and ends in the month of

November to December; but is mainly concentrated between the months of October and

November.

The currents are linked closely to the movements of the earth and the exposure of the

oceans to the solar rays. In turn, the sea-atmosphere interaction determines the properties

of heat and humidity of the air masses that circulate through the oceans, affecting heavily

the meteorology which is manifested on the earth.

The characteristics of the air quality are modified by the presence of sources of

pollutants, of which in the project's area of influence, are distinguished only the

Panama City, Republic of Panama, January 2014

corresponding to mobile sources of existing landfill and vehicles that circulate in the area

and on the access roads.

During the visit in the project area were perceived characteristic smells of the garbage

dump located in the area.

The vegetation present in the project area is low, because the site has been conditioned

for the development of the different stages of other projects.

The current use of adjoining sites of the project corresponds to an area where there are

already established companies with operations similar to our project as are Atlantic

Pacific, S.A. (APSA) in the storage of fuel from the Atlantic Coast and the PETROPORT

with the storage of Liquefied Petroleum Gas which are neighbors of the area selected in

the Telfers Island.

Currently, in the city of Colon and the surrounding area, including the community of

Sabanitas, the management system of the wastewater consists basically in the sanitary

sewer of the I.D.A.A.N. In the city of Colón and its surroundings, including the

communities of Sabanitas, Cativa, Puerto Pilon, Villa Alondra and Cristobal, the

management system of the wastewater consists basically in the sanitary sewer system and

primary treatment in septic tanks and percolation Imhoff and seagrass beds. The

predominant productive activity of the community is oriented toward commercial,

industrial, transportation, storage.

2.4 More relevant information about the critical environmental

problems generated by the project

Avenida Ricardo J. Alfaro, Century Tower Building, Floor 2, Office 201
Tel: (507) 395-4335; Fax: (507) 395-4336; Cel.: 6540-2344

E-Mail: sermulsa @cableonda.net



Panama City, Republic of Panama, January 2014

The project is made up of two areas located in the marine area of the Caribbean Sea, a site of dredging and disposal. The area where the aim is to develop the project is a designated area for industrial use, where there are other similar industrial activities.

In the construction phase of the project for the purposes of the dredging could affect the landscape. Affected the air quality in the construction stage by contamination with dust, produced by the movement of soil and traffic of heavy equipment, and for possible bad smells at the same time you are giving the movement of the seabed for the dredging; however, at the stage of operation does not adversely impact the quality of surface water or groundwater or aggressive emissions to the environment.

In the case of the provision, in the area that has been designated to depose the waste, will have impacts on the management of solid waste product of dredging, however will not be the same importance.

Page 13

## 2.5 Short description of positive and negative impacts generated by the project

The potential **positive impacts** are: employment generation, improvement of the quality of life of the population, development and intensification of economic activities, increase in the value of the land uses compatible with the territorial planning.

The following are the possible **negative impacts** that can be generated in the middle by the actions of the project.

Table 2.5-1: Possible negative impacts

Potential Impact	Description
------------------	-------------

Panama City, Republic of Panama , January 2014

<b>Potential Impact</b>	Description
Changes in the quality of the sea water in the area of dredging and disposal site material.	During the process of dredging occurs a re-suspension of particles that negatively affect the quality of the sea water, increasing the turbidity and consequently to benthic and pelagic species. At the site of dredging, the contribution of new material also creates a temporary increase in turbidity, altering the quality of the water in the area.
Damage to the bodies of the fund	The dredging removes the agencies associated with the Fund, especially to benthic species of little displacement. At the site of the disposal of dredged material occurs a peculiar situation as the new material to be incorporated into the substrate and "fall" on the bodies of the area may directly affect species, especially the sessile.
Alteration of the benthic habitat in the area of dredging and disposal site material	In the area of dredging the material or the bottom sediment will be removed, completely eliminating the existing habitats, habitat alteration carried, regardless of the animals who are residents of the same. In the disposal site of the material, the habitat is covered by new sediments, which directly affects the morphology of the benthos, depending on the volume of downloaded material.
Affectation to pelagic organisms	The anthropogenic activities affect to a greater or lesser degree pelagic organisms. During the dredging these tend to move away from areas of high activity, while at the site of the disposal of material can be affected by the mechanical action of particulates which alter their environment.
Resuspension of sediments and turbidity	During the dredging and discharge of dredged material bottom sediments are mechanically removed and suspended in the water column. Heavier sediments quickly settle, but the fine sediments, clays and silts remain in suspension and these are transported by the currents and swells covering large areas and generating turbidity, and increasing the concentration of suspended solids, surpassing the natural condition.
Changes to the bathymetry of the area dredged and download zone	The alterations of the seafloor topography causes an increase of the depths of the channels generating changes in the cross- sectional, longitudinal profiles and formation of dunes or promontories can modify the flow pattern of the affected area.
Alteration in the hydrodynamics	This impact occurs with increasing depth and formations of channels and training of Promontories

Panama City, Republic of Panama, January 2014

<b>Potential Impact</b>	Description
Alteration of the quality of the waters	Would correspond to a variation of physical-chemical concentrations that have the waters with respect to the base line, due to the movement of earth and rock, loading and transport of materials, movement and operation of equipment, machinery and vehicles, waste management, use and management of hazardous substances or contaminants. These actions can produce the contribution of pollutants by inappropriate practices or accidental spills.
Risk of damage to the fauna, by the levels of noise generated	This impact would be submitted when the elements of the fauna present in the project areas and its surroundings, are affected in their habits due to an increase in the levels, frequencies and durations of noise. This can affect the habits, migration, reproductive rights, among others.
Risk of accidents	Would consist in the possibility of a worker suffering a certain damage resulting from their work activity. Are considered diseases, diseases or injuries with reason or on the occasion of the work.

Source: Prepared by the consultant. 2013

Page 15

# 2.6 Description of mitigation measures, monitoring, surveillance and control provided for in respect of each type of environmental impact identified.

The following are recommended mitigation measures:

## Measures for the Control of the Dispersion of particles of sediment (Site of dredging and disposal site)

Although it is very difficult to establish a mitigation measure are listed some recommendations.

• Efficient use of a low invasive dredging equipment. You must use a hydraulic dredger. The suction dredge for drag, is Split type (opening to the east) or with Gates of Fund is the most appropriate alternative for the dredging.

Panama City, Republic of Panama, January 2014

- Use the Protocol available through default m 200 cells and determine the initial point of discharge, by in situ verification, as well as its dispersion.
- To characterize the physico-chemical oceanographic conditions and during a spill weekly and set control points in nearby areas. Modeling the pen of turbidity.
- Ensure that the disposal of dredged material is carried out in accordance with the quadrants established within the disposal sites, checking the position of the coordinates of each quadrant through the use of a GPS.
- Ongoing coordination of the activities of dredging and disposal, to prevent the discharge of dredged materials fine during the occurrence of adverse weather conditions.
- Implement the measures for the control of the deterioration of the quality of sea water, corresponding to the turbidity.
- Implementation of the Plan of monitoring of the quality of marine water and sediment.

To optimize the speed of sucking and pumping of dredged material

- Establish a program of permanent control of the use and maintenance of the equipment to be used in the dredging, so that there is no leakage or loss of fuel or lubricants. The maintenance program for the team must ensure the operation of the equipment in an efficient manner and without any leaks.
- Fuels and lubricants must be disposed of in suitable containers. In addition, the
  greasing, supply and transfer of fuels and lubricants in open sea shall be carried
  out by trained personnel to meet the standards of environmental quality for
  waters. Collect and recycle the lubricants and greases during and after the actions
  of maintenance dredging equipment, complying with the Law 6 of 2007.
- All wastes that are generated during the dredging, must be collected, deposited in punches and transported to the landfill.
- Do not discharge ballast water, waste or throw solid waste to the sea.

Panama City, Republic of Panama, January 2014

- To implement the norms and conventions (MARPOL 73-78) to reduce marine pollution by oil spills
- Train staff on issues related to spills and accidents with substances such as fuel or lubricants;
- Dispose of absorbent oil and floating barriers to avoid short-term the dispersion of hydrocarbons in the water.
- Apply the technical requirements for the implementation of dredging works in accordance with the Panama Maritime Authority (AMP);
- Comply with what is established in the 35-2000 DGNTI-COPANIT Standard on Water, Liquid Effluent Discharge directly to bodies and bodies of surface water and groundwater, continental and maritime.
- Implement the plan for monitoring the quality of the marine water and sediment.
- Implement measures of monitoring, surveillance and control such as visual inspections and periodic monitoring of the water quality of both at the stage of construction and operation.

Page 17

### Measures to control the spillage of Dredged Material During Transportation

- Mark a safe path for the transport of dredged material to the disposal site material.
- Do not overfill the transport equipment of dredged material;
- Inspect and give frequent maintenance to the system of floodgates to drain, to ensure their proper functioning;
- View from the deck of the barge, the possible loss of dredged material by overflow from the tub of containment during the transfer of the same;
- To ensure, through the use of a GPS, that sediments are deposited within the designated as final disposal site and not outside of it;
- Check that the Out of disposal sites, after depositing the material, the floodgates are properly closed



Panama City, Republic of Panama, January 2014

 Carry out a bathymetry of the dredging area and the final disposal site once the dredging activity;

 Comply with what is established in the 35-2000 DGNTI-COPANIT Standard on Water, Liquid Effluent Discharge directly to bodies and bodies of surface water and groundwater, continental and maritime and

• Implement measures of monitoring, surveillance and control such as visual inspections and periodic monitoring of the quality of the water.

2.7. Description of the citizen participation plan.

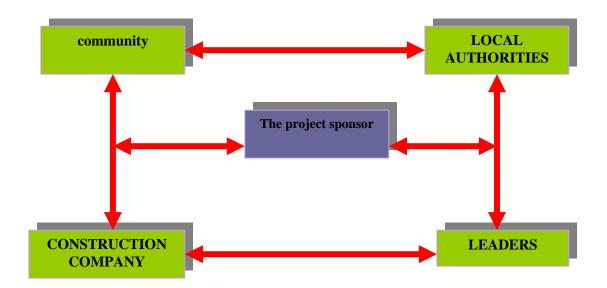
Depending on the scope of the Executive Decree 123 of 14 August 2009, in its Chapter II: The Citizen Participation Plan, Article 30, we describe as developed by the consultant team in this area.

**A. Identification of key actors** within the area of influence of the project, work or activity (communities, authorities, organizations, community boards, environmental advisory councils, other).

The actors involved in the project which is the subject of study, can be clearly observed in the scheme below.

Figure 1.7-1: Actors involved in the study

Panama City, Republic of Panama, January 2014



The relationship that must exist between the different actors involved in the implementation of the project is broadly reflected in the figure. This implies a close relationship between the different actors, which allows an absolute communication and trust between them, which ensures continuity of the project. The fundamental actor of the work, is identified with the community to avoid misunderstanding and mistrust.

**B. Participation techniques** employed to key stakeholders (surveys, interviews, workshops, assemblies, meetings, etc.), the results obtained and its analysis.

Within the participatory techniques employed, we have the implementation of survey, informal interviews. Everything was led by a document attached in Annex  $N^{\circ}$  6. The results in our view were satisfactory and can be seen clearly in point 8.3 (local perception on the project, work or activity (through the Citizen Participation Plan). An objective analysis of the results of the Plan of participation, the acceptance of the work but, with some apprehensions that are no more than a reflection of lack of information and domain on the subject of the work proposal.



Panama City, Republic of Panama , January 2014

C. Techniques of dissemination of information employees. Given the complexity and dominion of the topic to be discussed, was used as the diffusion technique, the open conversation. This allowed a direct relationship with the main actors of the project. This discussion was allowed in the first place, trust between them and, on the other hand, a comprehensive explanation of the scope of work proposal for its development. In the

annex is an informative document of Notice of Public Consultation, which was used as a

guide to inform the community about the scope and development of the work proposal.

D. Information request and response to the community. One of the concerns

presented by the community is the contamination of the environment, fauna, flora and

people. If it is true, was expanded in some way the explanation of the scope of the work,

it is recommended that the implementation of alternatives that permit the increase, to the

extent possible, the degree of knowledge of the community on the proposed project. This

will help to avoid any disagreement about the project, once the implementation of the

same. This is the best means of responding to the requests for information and response

to the same.

E. Contributions of key actors. For the phase that involved the community in the

Citizen Participation Plan, one of the greatest contributions, was offered by the consultant

team. The contact between the two sides, cleared my doubts with the daily live and

evolve in the area you have chosen to run the project. In the analysis of point b

(participatory techniques employed to key stakeholders (surveys, interviews, workshops,

assemblies, meetings, etc.), the results obtained and its analysis), with clarity, the latent

concern of the inhabitants of the area of influence of the project and the mechanisms that

the consultant team poses to settle the differences indicated by them.

**F. Identification and resolution of possible** conflicts generated or strengthened by the

project. A fundamental aspect that must be considered by the managers of the work, is to

maintain a direct and permanent communication with the community, so that if it were

Avenida Ricardo J. Alfaro, Century Tower Building, Floor 2, Office 201 Tel: (507) 395-4335; Fax: (507) 395-4336; Cel.: 6540-2344 E-Mail: sermulsa @cableonda.net

SERMUL
MANAGEMENT, S.A.
SERVICIOS MÚLTIPLES

Panama City, Republic of Panama , January 2014

ever to be some inconvenience, this can be remedied by means of dialog and understanding between the parties. It is advisable and prudent, provide all possible opportunities to those who express affectation or disagreement around the project, as well as delivering answers that satisfy the nonconformity of the affected.

To occur some incident in this regard, we must not lose sight of the three fundamental characteristics for the resolution of conflicts and which we quote below: Focus the dispute to apply a solution, the negotiations must be based on the interest and can be supported with the existence of a third of impartial type.

It is the responsibility of the Company, strict compliance with the agreements established with the Community, prior to the start of the construction of the work or any that may arise during the process or when it is to start operations. This will help to ensure the strengthening of the relations that should prevail between the Community and the promoter of the project.

Page 21

### 2.8. Sources of Information Used

- Analysis of tides, currents, waves, and dispersion of the plume of sediment on the site of dredging and disposal (Bay).
- Analysis of tides, currents, waves, and dispersion of the plume of sediment on the site of dredging and disposal (Lemon).
- Bernal, G.; Poveda, G.; Roldán, P. and C. Andrade. (2006). Patterns of variability of sea surface temperatures in the Colombian Caribbean coast. Rev. Acad.Colomb. Cienc., 115(30): 195-208.
- CITES, 1996. Appendices I, II and III, to the Convention on International Trade in Endangered Species of Wild Fauna and Flora.
- The Comptroller General of the Republic, Statistics and Census. 2001. Panama in figures.

Panama City, Republic of Panama, January 2014

- The Comptroller General of the Republic. 2000. National censuses of population, VI. Directorate of Statistics and Censuses.
- Fudis, Sustainable Development. 2006. Local Diagnostic and Statistics
- Management of Hydrometeorology and Studies of ETESA. 2003. Data from weather stations of Panama (Graphs of daily temperature and precipitation).
- Holdridge, L. R. 1996. Ecology based on areas of life. IICA, San José, Costa Rica. 216 pages.
- National Geographic Institute "Tommy". 1988. National Atlas of the Republic of Panama.
- Kwiecinski, B. D'Croz L. 1994 Scientia- Panama, vol. 2. Values that are obtained from the ratio of the amplitudes of four of the main harmonic constants of a port and that determine the regime or type of tide that corresponds (K1 + O1)/(M2+S2).
- Law 23 of 23 January 1967, which protect certain species that are in serious threat of extinction.
- Martinez Alier and Klaus Schlupmann. <u>"The Ecology and the Economy"</u>. The Economic Culture Fund, Mexico, 1991
  - Mendez, E. 1970. The main wild mammals of Panama. The Gorgas Memorial Laboratory, Panama, 282 pp.
  - Naval Oceanographic Office. 1963. Atlas of Nautical Charts of pilots, waters of Central America and the South Atlantic Ocean, United States of North America.
     53p.
- Perelló Sivera, John. <u>Environmental economics"</u>. <u>U</u>. IN ALICANTE, Spain,
  - Peter Singer. "Compendium of Ethics". ALIANZA EDITORIAL, Spain, 1995
  - R. Whittaker. "Communities and Ecosystems". McMILLAN, New York, 1978
  - DGNTI-COPANIT Technical Regulation 35-2000. Discharges of liquid effluents directly to bodies and masses of surface water and groundwater.



Panama City, Republic of Panama , January 2014

 DGNTI-COPANIT Technical Regulation 39-2000. Discharges of liquid effluents directly to wastewater collection systems.

### 3.0 INTRODUCTION

### 3.1 Scope, objectives and methodology of the study presented.

The document that was prepared and presented for the evaluation of the ANAM has as **objective to** analyze the impacts that can lead to the development activities of the dredging and disposal of wastes and recommend measures for the minimization of the negative effects. Another objective of the document submitted is to obtain the permission of the ANAM. To achieve these objectives has been developed the **scope** of the study presented: a detailed evaluation of the area where the aim is to develop the project, an analysis of the activities of the project and its consequence (impacts that may cause) for the natural environment, development of Environmental Management Plan which will minimize the negative effect that you will be able to have the development of the project for the natural environment. The **methodology** used consists of:

- Development of a work schedule.
- Visits, travel to the area where the aim is to develop the project by the interdisciplinary team, collection of field information related to natural environmental factors: physical, biological and socioeconomic aspects.
- Socio-economic data collection and application of adjacent to the population survey on the acceptance of the project, interviews with persons representing the community and the government sector, in compliance with the regulatory process.

Panama City, Republic of Panama, January 2014

Collection of statistical data on the population of the area, climate, geology or

other bibliographic aspects.

Interview with professionals who know the construction sector and the energy,

and the problems that may arise with the development of the project.

Consultations on the internet.

Analysis of the activities of the project in its different stages, the infrastructure

build, financial data and other information relevant to this.

Analysis of the activities of the project versus factors of the natural environment

made by each team.

Discussion of the impacts identified and recommended mitigation measures.

Development of the document.

Recommendations or suggestions needed to achieve the goals proposed to the

project promoter. At the time of delivery of the final document, is aware of all the

commitments made to the developer and responsible for the environmental part of

the project.

3.2. Categorization: Justification of the category of the EsIA in function

of the environmental protection

Avenida Ricardo J. Alfaro, Century Tower Building, Floor 2, Office 201 Tel: (507) 395-4335; Fax: (507) 395-4336; Cel.: 6540-2344 E-Mail: sermulsa @cableonda.net

> Page 25

SERMUL MANAGEMENT, S.A.

Panama City, Republic of Panama, January 2014

During the assessment of the environmental impact of the project, it was identified that this affects the Criterion 1 of environmental protection in their paragraphs b, c, and e., so

a study category II.

The Criterion 2 is defined when the project generates or presents a risk to the health of

the population, flora and fauna and the environment in general. To determine the level of

risk, consider the following factors:

B. The generation of flowing liquid, gaseous emissions, solid waste or their

combinations whose concentrations exceed the maximum permissible limits established

in the regulations of environmental quality;

C. The levels, frequency, and duration of noise, vibration, and/or radiation;

E. The composition, quality and quantity of fugitive emissions of gases or particles

generated in the different stages of development of the proposed action.

4.0 GENERAL INFORMATION

Lemon Bay is in the process of building infrastructure to accommodate the provision of

services to the growing requirements of the shipping industry demand, particularly of the

leased lines to fuel. For this reason, we must increase the available depths up to 14 m in

the area of location or construction of the new pier, which is located in the eastern sector

of the bay, on the island Telfer and the navigation channel.

**Dredging Area** 

The study area is located in the marine area close to Telfers Island in the province of

Colon and consists in the dredging of an area of 295,839.53 m2 for the adequacy of the

Avenida Ricardo J. Alfaro, Century Tower Building, Floor 2, Office 201 Tel: (507) 395-4335; Fax: (507) 395-4336; Cel.: 6540-2344 E-Mail: sermulsa @cableonda.net



Panama City, Republic of Panama, January 2014

seabed by the construction of a pier. The conditions for the use of the marine area, in general, are mainly related to maritime and port activities. Due to its location, you can receive input of fresh water product of the activities and proximity to the Panama Canal.

In general, all this area receives inputs of sediment or particles in suspension product of the passage of ships through the locks of Gatún and the consequent contribution of freshwater the Gatun Lake. Although it does not seem to be a determining factor in areas very close to these downloads of fresh water, there may be differences in the salinity gradients given the same operations of the Canal, in addition there may be an interesting contribution of particles in suspension, which may in turn affect the composition of benthic fauna.

### Area of provision of material

The area of the disposal of the dredged material is located approximately 12 kilometers north of the dredging area, which is within the following area:

Point 1: 0619319E/1045043N;

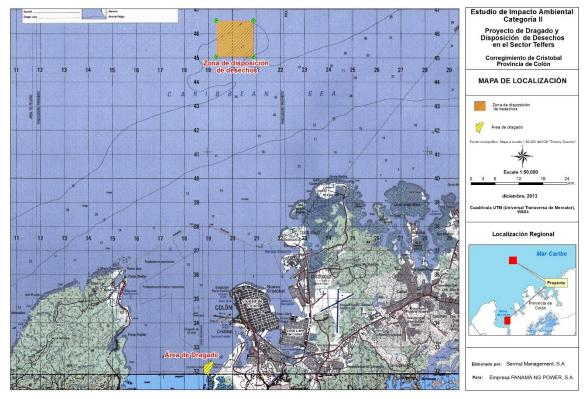
Point 2: 0620864E/1045043;

Point 3:0620864E/1046553;

Point 4: 0619319E/1046553N.

Panama City, Republic of Panama, January 2014

### 4-1: Location of the area of dredging and disposal of waste



Page 27

This area has been assigned by the Panama Maritime Authority to carry out the discharge of dredged material in the coastal zone.

The volume of dredging would be by an order of the 2.4 million cubic meters which shall be deposited in the disposal site; it has an approximate area of 225 hectares and a volume of 67,500.000 M3 and a depth of 30 m, with strong to very strong; where the directional effect of the tide is negligible. Dominates the subcontinental system flows, produced by the cyclonic rotation of the undertow of Panama with a NE direction, JAN.

In addition to the above, it is important to mention that there are also possibilities to dispose waste in areas closest. In this sense, the current soil studies indicate that there is a significant volume of material Gatun to dislodge, and this material is ideal for filling the ground in 1 to 2 m above the current level (which is equivalent to the level of the tracks)



Page

28

Panama City, Republic of Panama , January 2014

so if so, you may have 1.2 million m<sup>3</sup>, which would be in the same line of the dredger directly to the ground. In this regard, it would then be depositing a lower amount of waste in the area of the sea.

### 4.1 The Promoter

The project sponsor is **PANAMA NG POWER, S.A.**, whose backgrounds are detailed below:

• Public Register : : 691187 Doc.: 1725036

• Legal representative : **JOSÉ DAPELO BENITES** 

• Passport : No. C488000

• Telephone : +507 394-7660 / +507 394-7661

• Fax : +507 394-5600

• E-mail : <u>jfabreqa@lnqqrouppanama.com</u>

• Physical Address : Punta Paitilla, Colunge Gil Street, House F-

14

• Contact Person : Lic. Julio Fabrega

The company signed with the Panamanian State a lease and investment with an option to purchase 48 hectares of 5945.08 m<sup>2</sup>, divided into two lots, for a term of 40 years (Cabinet Resolution No.7 of 19 January 2010). The land is located in the sector of Telfers, Corregimiento de Cristobal, Colon district, province of Colon.

### 4.2 Peace and issued by the Department of Finance of ANAM

In the Annex No.1 is attached good standing certificate and the receipt of payment of the assessment of the EsIA.

MANAGEMENT, S.A.

Panama City, Republic of Panama, January 2014

5.0 PROJECT DESCRIPTION

**SERMUL** 

As described in the previous point, Lemon Bay is in the process of building infrastructure

to accommodate the provision of services to the growing requirements of the shipping

industry demand, particularly of the leased lines to fuel. For this reason, we must increase

the available depths up to 14 m in the area of location or construction of the new pier,

which is located in the eastern sector of the bay, on the island Telfer and the navigation

channel.

**Dredging Area** 

The study area is located in the marine area close to Telfers Island in the province of

Colon and consists in the dredging of an area of 295,839.53 m2 for the adequacy of the

seabed by the construction of a pier. The conditions for the use of the marine area, in

general, are mainly related to maritime and port activities. Due to its location, you can

receive input of fresh water product of the activities and proximity to the Panama Canal.

In general, all this area receives inputs of sediment or particles in suspension product of

the passage of ships through the locks of Gatún and the consequent contribution of

freshwater the Gatun Lake. Although it does not seem to be a determining factor in

areas very close to these downloads of fresh water, there may be differences in the

salinity gradients given the same operations of the Canal, in addition there may be an

interesting contribution of particles in suspension, which may in turn affect the

composition of benthic fauna.

Area of provision of material

The area of the disposal of the dredged material is located approximately 12 kilometers

north of the dredging area, which is within the following area:

Avenida Ricardo J. Alfaro, Century Tower Building, Floor 2, Office 201 Tel: (507) 395-4335; Fax: (507) 395-4336; Cel.: 6540-2344

E-Mail: sermulsa @cableonda.net

**SERMUL** MANAGEMENT, S.A.

Panama City, Republic of Panama, January 2014

Point 1: 0619319E/1045043N;

Point 2: 0620864E/1045043;

Point 3:0620864E/1046553;

Point 4: 0619319E/1046553N.

This area has been assigned by the Panama Maritime Authority to carry out the discharge

of dredged material in the coastal zone.

The volume of dredging would be by an order of the 2.4 million cubic meters which shall

be deposited in the disposal site; it has an approximate area of 225 hectares and a volume

of 67,500.000 M3 and a depth of 30 m, with strong to very strong; where the directional

effect of the tide is negligible. Dominates the subinerciales system flows, produced by the

cyclonic rotation of the undertow of Panama with a NE direction, JAN.

In addition to the above, it is important to mention that there are also possibilities to

dispose waste in areas closest. In this sense, the current soil studies indicate that there is

a significant volume of material Gatun to dislodge, and this material is ideal for filling the

ground in 1 to 2 m above the current level (which is equivalent to the level of the tracks)

so if so, you may have 1.2 million m<sup>3</sup>, which would be in the same line of the dredger

directly to the ground. In this regard, it would then be depositing a lower amount of

waste in the area of the sea.

The dredging will be carried out through the use of drag hopper dredgers Cutter Suction

Dredges, and barges Split type.

Hopper dredges by drag consist in a boat with a system of pumps and hoppers where to

download the dredged material: This type of dredger removes the material, using

Avenida Ricardo J. Alfaro, Century Tower Building, Floor 2, Office 201 Tel: (507) 395-4335; Fax: (507) 395-4336; Cel.: 6540-2344 E-Mail: sermulsa @cableonda.net

Panama City, Republic of Panama, January 2014

dredges what sucks and pumps using a centrifugal pump and deposits within the dredger

in hoppers, to finally download it in the areas of provision on land or sea.

One of the dredges of possible use, it would be the dredger Fillipo Brunelleschi type

which is of the kind referred to and has a capacity of 11,300 m3, a length of 142.5m, a

width of 27.5 m, the suction pipe has a diameter of 1,200mm, the power of 3,400KW

suction pump and pumping of 7,500KW propulsion power of 2X 5.750KW.

The potential environmental impacts generated by these dredgers in dredging operations

and discharge are the turbidity by suspension of sediments and the degree of these

impacts will depend on the type of material to be removed and the area of landfill. The

disadvantage of this dredger is precisely the turbidity by suspension of fine sediments

through the overflow of the hoppers (overflow) and dredges during removal of material.

The most important aspect of this dredger is that they can be reduced with the use of

dredges and environmental control of the overflow tank.

Another of the dredgers of possible use is the type Cutter Suction Dredgers cutter suction

dredgers (Hondius). This has a length of 86.7 m, Width 19.0 m, draft of 2.95 m, depth of

dredging 20.5m, diameter 900 mm suction pipe and tube diameter 800mm.

Barges Split type (DC 26), capacity of 2000 m3. Length 80.0 m, 14.5 m wide. Timing

loaded 4.50 m, propulsion power 2x675KW, 10.1 speed hub.

5.1. Objective of the project, work or activity and its justification.

The objective of the project is directly related to the increase of the depths in the area of

location or construction of the new pier.

**The justification** of the project can be summarized in the following:

Avenida Ricardo J. Alfaro, Century Tower Building, Floor 2, Office 201 Tel: (507) 395-4335; Fax: (507) 395-4336; Cel.: 6540-2344 E-Mail: sermulsa @cableonda.net



Panama City, Republic of Panama , January 2014

 Accommodate the provision of services to the growing demand requirements of the shipping sector, particularly of the leased lines to fuel

• Increase the available depths up to 14 m in the area of location or construction of the new pier

5.2. Geographical location including map in scale 1:50.000 and UTM coordinates or geographic polygon from the project.

The project will be developed in the land, given in the lease, the company's LNG GROUP PANAMA S.A., in the corregimiento of Cristóbal, district and province of Colón.

See Annex No.3. Map of geographical location.

Page

The project is located with the following coordinates in UTM:

Point 1: 0619319E/1045043N;

Point 2: 0620864E/1045043;

Point 3:0620864E/1046553;

Point 4: 0619319E/1046553N.

5.3. Legislation, standards, techniques and instruments of environmental management and its relationship with the project, work or activity.

Below, the following table:

5.3-1: Legislation and technical and environmental standards that regulate the Sector and the project, work or activity

Panama City, Republic of Panama , January 2014

Legislation	Topic	Comments
Act No.1 of 3 February 1994, the Forestry Law	To establish the forestry legislation of the Republic of Panama and other provisions.	Establishes the procedure for the felling of trees. Resolution AG-0054-20004, which establishes the procedure for the clearing of grasslands.
Law 24 of 7 June 1995, Wildlife Law	."By establishing the Wildlife Legislation in the Republic of Panama". Published in the Official Gazette No.22,801, of 9 June.	Establishes sanctions for those who kill, capture, retain, trade or traffic in wildlife species.
Executive Decree No. 2 of 21 April 1997	Creates the Inter-Agency Technical Committee of Health, Occupational Health and Safety	Health, Hygiene and Occupational Safety for chemical substances.
Law No. 41 General of Environment, 1 July 1998	It sets out the principles and basic standards for the protection, conservation and restoration of the environment, promoting the sustainable use of natural resources.	Law that governs everything related to environment and natural resources in general
Decree Law No. 7 of 10 February 1998	By establishing the Maritime Authority of Panama, unify the various maritime powers of the public administration and other provisions are issued".	Creation of the Panama Maritime Authority (AMP)
Executive Decree 255 of 18 December 1998	Regulates Law No. 36 of 1996 (ART.7, 8 and 10) and introducing other provisions. Regulates the parameters of pollutants for motor vehicles and the measurement of opacity for diesel vehicles	Control Vehicular Emissions. Control of paints, lacquers, varnishes and other substances with lead content. Biological Exposure Index and allowable levels of pollution. Management and control of wastes.
Resolution No. 506 of 6 October 1999	By which the Minister of Commerce and Industry, approves the technical regulation DGNTI COPANIT 442000 Industrial Health and Safety.	Conditions of health and safety at work environment where noise is generated.
Technical Regulation 35-2000 COPANIT DGNTI -	"Amending Resolution No. 351 of 26 July 2000, which Approves the Technical Regulation 35-2000 COPANIT DGNTI Water. Liquid Effluent Discharge directly to bodies and bodies of water	Liquid Effluent Discharge directly to bodies and bodies of water surface and

Panama City, Republic of Panama , January 2014

Legislation	Topic	Comments
	Surface and groundwater"	
Technical Regulation DGNTI- 44-2000	Industrial Health and Safety, Hygiene and Safety Conditions in work environments where noise is generated.	and safety in work
Decree No. 306 of 4 September 2002	By adopting the regulations for the control of noise in public spaces, residential areas or room, as well as in occupational settings.	Everything related to noise in public spaces, residential areas or room, as well as in occupational settings
Decree No. 1 of 15 January 2004	Which is determined by the noise levels for residential and industrial areas.	
Executive Decree No. 123 of 14 August 2009.	Which regulates the Chapter II of Title IV of the Act 41 of 1 July 1998, General of Environment of the Republic of Panama.	Decree that governs everything related with the Environmental Impact Assessment Process
Law 44 of 31 August 1999	Which approves the limits of the Panama Canal Watershed	Boundaries of the Canal Watershed
Law No.44 of 23 November 2006	Creating the Aquatic Resources Authority of Panama	Creates the ARAP and everything related to coastal and marine resources and aquaculture.
Rules of Procedure adopted by Agreement No. 151 of 21 November 2007	Compendium of the regulation of the use of the area of compatibility with the Operation of the Canal and of the waters and shores of the Channel	Approved regulations on the use of the area of compatibility of the banks of the canal
Cabinet Resolution No. 7 of 19 January 2010	Approves the lease and investment with an option to purchase of a land area of 48 hectares for a term of 40 years.	Investment and lease with option to purchase
Cabinet Resolution No. 43 of 13 April 2010	You change the Cabinet Resolution No. 7 of 19 January 2010 by amending paragraphs 7, 8 and 12 of Article 2 and repealing section 14 of article 2 of the said resolution	Modifies the Cabinet Resolution No. 7 of 19 January 2010



Panama City, Republic of Panama, January 2014

5.4. Description of the phases of the project, work or activity.

The project in its development includes four phases: planning, construction, operation

and abandonment. As this is an activity of dredging, the stage of abandonment is

unlikely, however, before the operation of the project will be all project areas clean and

free of debris that have been produced by the activities of the project.

5.4.1. Planning.

In the stage of lifting of the information of field activities, among which we can mention:

• Collection of existing information and the conduct of preliminary field studies.

• The second stage consists of field studies of oceanology, among others.

The research work includes studies of current capacity and feasibility of drinking

water systems, sanitary service, electricity and communications.

• The preliminary geotechnical study produced an overview of the conditions of the

soil.

• The collection of documents and data required through the National Geographic

Institute Tommy Guard, for the field work, which includes the compilation of

maps, research of existing utilities and identification of limits of artificial and

natural project.

• Preparation of the environmental impact study and approval.

• Obtaining all permits with the corresponding authorities.

**5.4.2.** Construction/implementation.

Panama City, Republic of Panama, January 2014

The construction of the project involves activities such as dredging the area, movement and removal of waste product of dredging, transport of wastes, and waste disposal.

The main tasks in the construction phase of the project, are the following:

- Choice and definition of the type of dredger for the area
- Development and management of procedures to ensure quality control.
- Activities in the field.
- Design and control of the route for the disposal of waste

The activities mentioned above, the field work is relevant from an environmental point of view, since the actions that will be taken for the physical works of the project, constitute potential sources of impact.

Table 5.4.2-1 activities or actions of the project and duration in the Construction Stage

Table 5.4.2-1 activities of actions of the project and duration in the Construction Stage		
Actions	Duration of its Effects (Permanent or Temporary)	
Hiring of labor	Temporary and Permanent	
Movement of equipment in work (heavy and light)	Temporary/Permanent	
Fixed machinery operation	Temporary	
Fetching water for domestic use	Temporary	
Signaling	Permanent	
Domestic solid waste management	Temporary	
Domestic liquid waste management	Temporary	
Install / Generation of Activities and Services	Temporary	
Vehicle traffic entering the project	Temporary	

### Hiring of labor

For the implementation of the project works (construction and operation), will require temporary labor and permanent. The first referred in particular to working positions offered for the construction of the project and the estimation of indirect jobs that this will

SERMUL
MANAGEMENT, S.A.
SERVICIOS MÚLTIPLES

" Environmental Impact Study (Category II): " Dredging and waste disposal Project on Telfers Area, Township of Cristóbal, district and province of Colón"

Panama City, Republic of Panama, January 2014

lead, which have been estimated in total 2.000 new jobs, direct and indirect, and during the operation stage of the Project 500 new direct jobs and indirect.

Loading and transport of construction materials and equipment

Be Used trucks of various sizes. The fuel in the diesel equipment is usually. However, they will also be used computers to gasoline.

Vehicle traffic entering the project

The traffic of vehicles that will access the project will increase the volume to that existing in the area of community activities, and at the present time do not hinder the track and the daily circulation of the sector, do not cause danger, injury or unnecessary inconvenience to persons, or damage to property.

**Fixed machinery operation** 

Special care will be taken in controlling the potential emissions and spills liquids or solids, so as to ensure the safe operation and non-polluting. Be established in areas that allow for the containment and treatment of spills in the event occurs, which is provided for in the Contingency Plan.

Physical protection of soils

Does not apply

**Arborization** 

Does not apply

Fetching water for domestic use

The system of aqueduct of the project to interconnect to the existing network of I.D.A.A.N.

Panama City, Republic of Panama, January 2014

Signaling

It marked the areas of work and those that are risky, indicating the precautions and safety

measures which must be met.

**SERMUL** 

Informational signs, such as the name of your site. Preventive measures, such as signals

the signals from hazardous areas.

Management of stormwater drainage and rainwater

Does not apply

5.4.3. Operation.

During the operation stage, water quality is affected by periodic dredging for the

maintenance of the channels or docks. In this case, the alterations are more that all

temporary staff in both locations: site of dredging and disposal of dredged material.

Equally, the benthic organisms will only be affected by periodic dredging to perform

maintenance. These Dragados, albeit on a smaller scale, repeated the violation that

occurred during the construction phase. This situation occurs in the same way in the

disposal site material, however, its effects are many children given the frequency in

which to carry out dredging.

During the operation stage of the spring, it is expected that there will be changes in the

conditions in which the marine benthos, except that temporarily cause the propellers of

boats in relatively shallow areas at the time of berthing. However, these effects on the

benthos should be minimal and temporary. The same is true with the periodic

maintenance of the canals and docks.

During the operation does not expect major changes or effects on pelagic organisms, as

these are often subject to maintenance activities and for relatively short periods.

#### 5.4.4. Abandonment.

It is not considered stage of abandonment in this project, however, once the construction phase and before starting the operation of the project will leave the place totally clear of debris and completely clean will all project areas clean and free of debris that have been produced by the activities of the project.

PHASES	DURATION	DESCRIPTION	
I	90 days	permits and governmental authorizations	
I	120 days	negotiating financing and	
		funding conditions I 60 days signing of contracts	
II	270 days	dredging and disposal of waste	

## 5.4.5. Schedule and run-time I dredging and disposal of waste

The project will begin with the dredging and subsequently the transport and disposal of the waste.

According to what is established in the lease and investment, the implementation of the project will be carried out according to the schedule attached.

Table 5.4 .5-1: Schedule of Implementation of the Project



Panama City, Republic of Panama , January 2014

# 5.5. To develop infrastructure and equipment to be used

Dredgers of court type Fillipo Brunelleschi and barges to transport and waste disposal basically, and trucks for the transportation of fuels (diesel oils and other fuels for the dredge and barges).

Specifically be used the following equipment:

- Dredge Fillipo Brunelleschi cutting type
- Lower tool
- Tug
- Trailer
- Excavator
- Front Loader
- Line
- Bolts, welding.
- Tractor type D6
- Black Plastic

SERMUL
MANAGEMENT, S.A.
SERVICIOS MÚLTIPLES

" Environmental Impact Study (Category II): " Dredging and waste disposal Project on Telfers Area, Township of Cristóbal, district and province of Colón"

Panama City, Republic of Panama, January 2014

• Reusable Drain Boxes

• Reusable 26 Lines"

• Planks of wood 12

• Echo sounder

Boat

5.6. Input requirements during the construction/implementation and operation.

During the **construction** is used dredges and barges to transport and waste disposal basically, and trucks for the transport of fuels.

During the **implementation and operation**, you will be using the same machinery only that interventions for the dredging, transport and disposal, will only be during periods of maintenance and the material to remove will be much smaller, envisages the use of diesel oils and other fuels for the dredge and barges.

**5.6.1.** Needs of basic services (water, energy, sewage, roads, public transport, others).

The project does not require drinking water to more than the necessary for people who work in the construction and operation of the project. The same happens with the energy, sewage, etc.

**Transport and communications** 

It will carry out the works required for the connections of the telecommunication systems and data transmission.

Panama City, Republic of Panama, January 2014

### Aqueducts

There are facilities for the supply of potable water in the area and the I.D.A.A.N. is the responsible to provide the system, if necessary.

#### **Electricity**

During the process of building energy self-supplied is used more than the available in the public network. During the life of the project the electrical energy will be similarly self-supplied.

# 5.6.2. Labor (during the construction and operation), direct and indirect employment generated.

In the **construction phase you** will need the following staff (skilled and unskilled):

Page 42

- Structural Engineer
- Civil Engineer
- Surveyor
- Inspectors
- Administrative Staff (Manager, secretary, etc.)
- Foreman

In the stage of **operation** will require the following personnel:

Manager	1
Supervisors	3
Operators of the Barges	6
Wizards Of Operations	3
Assistant Manager	1
Cleaning Staff	2



Panama City, Republic of Panama, January 2014

Security 6

5.7. Handling and disposal of wastes in all phases.

5.7.1. Solid.

In the **construction phase**, the solid waste that this project is going to produce are:

Material Product of dredging, which shall be deposited in the sites that are set

out below.

Household waste generated in places of rest and feeding of workers (food,

paper, cans, plastics, and others). These waste will be deposited in the nearest

garbage dump.

These wastes are removed on a daily basis, of the place of work, construction debris,

waste materials, packaging materials and other similar. Any dirt or mud that has fallen on

the road will be cleaned. No one will be allowed to burn as a method of waste disposal. It

will comply with the laws of the Republic of Panama concerning transport and waste

disposal. The solid waste produced by the staff of the contractor shall be transported daily

from the site of the work to the nearest landfill.

In the **operation stage of** the solid waste generated in the project are:

Are basically the same, only on a much smaller amount, especially because they will be

during the stages of site maintenance dredging, transport and disposal of the same.

The stage of **abandonment** for this project is not, however, before the operation of the

project will be all project areas clean and free of debris that have been produced by the

activities of the project.

Page

Avenida Ricardo J. Alfaro, Century Tower Building, Floor 2, Office 201 Tel: (507) 395-4335; Fax: (507) 395-4336; Cel.: 6540-2344 E-Mail: sermulsa @cableonda.net

Panama City, Republic of Panama, January 2014

**5.7.2.** Liquid

In the construction phase, it is expected that the proposed project will generate the

following liquid waste:

• Possible spills of hydrocarbons and fuels from the equipment used in the dredging

and transport of the waste of the dredging.

• Fluid from the physiological needs of the workers who will work in the construction

of the project. Provide staff with portable toilets, waste will be collected by a

contractor who meets the standards of disposal of waste water and sludge. These will

be removed in accordance with the contractor for this task and waste generated is

deposited in authorized areas that comply with the standards of wastewater disposal.

Page

In the **operation stage of** liquid wastes that are generated are:

• The wastewater generated by the employees and from health services and sink

installed in the administrative office

It is not considered the stage of abandonment, for this project, however, before the

operation of the project will be all project areas clean and free of debris that have been

produced by the activities of the project.

**5.7.3.** Gaseous

In the **construction phase**, the gaseous waste that are generated are the gases of the

combustion products of the operation of the equipment used, such as dredge, etc. These

emissions are minimal, since this team consists of systems of control of exhaust gases.



Panama City, Republic of Panama, January 2014

In the **operation stage of** the main source of gaseous emissions be given during maintenance dredging.

5.7.4. Dangerous

Hazardous waste will not be generated during the construction and operation of the project.

5.8 Consistent with the Land Use Plan

The area where the dredging, corresponds to an area where they have already been carried out similar activities

Page

5.9 Overall amount of investment.

The estimated investment of the work is of B/. 20,000.000.00 (Twenty Million with 00/100 balboas)

6. Description of the physical environment

This chapter contains the history of the area of influence or baseline of the project, in accordance with the provisions laid down in Article 27, "Minimum Contents/Terms of Reference, the Environmental Impact Study", Studies Category II, of the Executive Decree No. 123 of 14 August 2009 <sup>3</sup>.

decree which regulates the Chapter II of Title IV of the Act 41 of 1 July 1998, General of Environment of the Republic of Panama."



Panama City, Republic of Panama , January 2014

The base line describes the components and environmental elements considering the positive and negative environmental impacts significantly adverse effects that may be associated with the project, as a result of activities and actions to be executed for the construction and operation of the project. The description of the area of influence is systematized by the environment and environmental component that is being analyzed, considering the following classification:



Panama City, Republic of Panama, January 2014

5 6-1: environmental components that govern the Environment

East	Components	
Physical	Climate	
	Meteorology	
	Hydrometeorology	
	Air Quality	
	Geology	
	Geomorphology	
	Soil Science	
	Noise	
Biological	Flora	
	Fauna	
Human and Cultural	Socio-economic	
	Economic Activities	
	Land use	
	Property, Land Tenure and Land	
	Value	
	Basic equipment and	
	infrastructure	
	Territorial	
	Protected Areas	
	Cultural Heritage	

Page

The environmental components and elements are described for the whole of the cartographically project, identifying each one of them when possible.

The bibliography and other sources of information, detailed in Section B - Executive Summary.

For the purposes of analysis, is identified as an area of study, formed by the Project Area (location of the project) and its area of influence, the latter subdivided into area of direct and indirect influence.



Panama City, Republic of Panama, January 2014

**6.1. Regional geological formations** 

The plains of the coast of Colon, where the project, belong to the group Aguadulce

training Rio Hato (QR - Aha) and lithological composition is characterized by the

presence of conglomerates, sandstones, shales, tobas, sandstones are not consolidated and

pumice. These materials belong to the group of sedimentary rocks, which for the training

Rio Hato and sedimentation in Gatun Locks at the end of the Quaternary period

(approximately 10.000 years ago), within the recent epoch, known as the Holocene epoch

of the Cenozoic Era.

The lithological conformation of the area has been influenced by the volcanic processes

of the activity of the "Valle de Anton", which can be seen through the presence of tuff

and pumice; the participation of mechanical and chemical processes that have developed

sedimentary rocks of the place.

Page 48

The most abundant types of sedimentary rocks belong to the group of "Terrigenas

Clastic", which are made up of fragments that come mainly from the disintegration of

silicate rocks. To this group belong the Terrigenas clastic rocks shales, sandstones and

conglomerates present in the area. The most plentiful type of these rocks are shales,

which are formed mainly by microscopic particles of silt and clay, in this way, depending

on the content of organic matter and iron oxides, shale present a variety of colors

including black, purple, red, brown, green and gray (as can be seen in the area). The shale

is not a rock and by the time has not been removed much value from it; with the

exception of its industrial importance as added ground coffee in the manufacture of

concrete.

The presence of conglomerates and sandstones is given by the existence of pebbles

cemented of fine materials, such as silt, sand and gravel. The CEMENTITIOUS are

usually the iron oxide, carbonate, and loamy materials sometimes silica. It should be

SERMUL
MANAGEMENT, S.A.
SERVICIOS MÚLTIPLES

"Environmental disposal Project of province of Colón

" Environmental Impact Study (Category II): " Dredging and waste disposal Project on Telfers Area, Township of Cristóbal, district and province of Colón"

Panama City, Republic of Panama, January 2014

noted that some types of sandstones are very resistant and are used as construction materials.

6.1 local geological units 1.

The stratigraphy of the area of the development of the project, in the top<sup>4</sup>, is characterized by non-consolidated sediments, filled with sand and corals. Underlying in addition, formations of lacustrine sediments <sup>5</sup> (sediments Holocenos), made up mainly of silty sand, silt and organic clays. Underlying lacustrine sediments, we find the rock mother, specifically of the Gatun Formation, which is made up of sandstone of medium to fine grain, shales, siltstones, hardboard, sandy clay and tuff. This Training "Gatun" is the one that predominates in the project area. At the top of this stratum, the rock is characterized by being of hardness soft to medium soft and at greater depth the rock is moderately hard. It is a rock of low resistance to the simple compression and due to its low hardness, can you dig with relative ease.

Page 49

6.2. Geomorphology

Does not apply to EsIA Category II.

6.3 Characterisation of the soil

6.3.1 Description of the use of the soil

The soil has a use of similar operations to the project (later the construction of the pier) such as Atlantic Pacific, S.A. (APSA) in the storage of fuel from the Atlantic Coast and the PETROPORT with the storage of Liquefied Petroleum Gas which are neighbors of the area selected in the Telfers Island.

ne area selected in the Tellers Island

Geological Map, Republic of Panama, Ministry of Trade and Industry, Mineral Resources, 1991

Geologic Map of the Panama Canal and Vicinity, Republic of Panama, 1980

Panama City, Republic of Panama, January 2014

We also develop activities of the authority of the Panama Canal and Panama Ports

Company.

**6.3.2 Demarcation of the property** 

The area is made up of **LOT B**, of 78,911.85 m<sup>2</sup>, with 30106-118990 Approved Level,

and the **polygon you04-01** of 400,000.00 m<sup>2</sup>, with 30106-118989 Approved Level,

which together have an area of 478,911.85 m<sup>2</sup>, which are part of the Farm No. 12875,

inscribed in the roll 18.598 1 document, in the section of the Interoceanic Region,

Province of Colon, of the Public Registry, located in the sector of Telfers, township of

Cristóbal, district and province of Colón. (See Appendix No. 1. Disclaimer The

property).

**6.3.3** Capacity of use and fitness

The agrological capacity in the area of the project, corresponds to soils of class V, VI and

VII (according to the classification of the Soil Conservation Service of U.S.A.), and

based on this classification is the ability to use is described below:

Class V:

With gentle slope, soils erodibility severe flood hazard, frequent, shallow soil depth,

flooded with poor drainage, ease of tillage of soil salinity, regular moderate to severe,

adverse weather (very wet), the practices of crops are possible on an occasional basis or

are not possible, stoniness low.

Avenida Ricardo J. Alfaro, Century Tower Building, Floor 2, Office 201 Tel: (507) 395-4335; Fax: (507) 395-4336; Cel.: 6540-2344 E-Mail: sermulsa @cableonda.net

SERMUL MANAGEMENT, S.A. " Environmental Impact Study (Category II): " Dredging and waste disposal Project on Telfers Area, Township of Cristóbal, district and province of Colón"

Panama City, Republic of Panama, January 2014

This kind of soil is not suitable for crops, but it is appropriate to maintain permanent vegetation as natural forests, reforestation, grassland and maintenance of wildlife. They are soils almost plains with one, or more of a limitation of the following type:

- Standing Hidromorfia, even with drains.
- Frequent flooding by water courses.
- Severe climatic conditions.

#### **Class VI:**

Suitable soils to support a permanent vegetation, being able to devote to pastures or forests with moderate restrictions. They are not suitable for cultivation, and the severe limitations that restrict their use to grazing, forest masses and maintenance of wildlife.

Page 51

They are soils with uncorrectable permanent constraints such as:

- Susceptible to severe erosion.
- Acute effects of erosion in the past.
- Shallow rooting zone.
- Excessive humidity or inundabilidad.
- Low water retention capacity.
- High salinity or alkalinity.
- Severe weather factors.

It is usually necessary to implement improvement measures for pastures, such as seeds, fertilizers, whitewashed, drainage practices, such as furrows to level, named pipes, or practices of both types at the same time. The poor state of these soils can lead to depletion of the vegetation.

Panama City, Republic of Panama, January 2014

**Class VII:** 

They are soils appropriate to maintain a permanent vegetation with severe restrictions.

Have very severe limitations that make them unsuitable for crops and restrict their use,

grazing, to the forest masses or to the maintenance of wildlife. The restrictions are more

severe than those of the soils of the Class VI. Permanent limitations is difficult to correct

such as the following:

Very high Erosionabilidad.

• Surface soils of very thin.

• Stoniness high.

• Standing Hidromorfia.

Very high salinity or alkalinity.

• Unfavorable weather.

• Other very severe limitations.

These soils may not be used with freedom for grazing, except that apply management

practices such as fertilization, careful regulation of grazing, Resiembras of protection. It

is recommended that most of these soils are intended for forests, more than to pastures, in

which case it shall exclude livestock and prevent fires. Are not appropriate for

agricultural crops, pasture or commercial reforestation. To be classified as areas of

natural protection.

The project area has traditionally been used for activities related to the adjacent port

facilities and distribution of liquefied gas. Prior to and during the Second World War,

specialized initially for management of solid waste.

He was abandoned by the Navy of the United States about 1.950 and since then operates

a landfill without the conditions of treatment.

Avenida Ricardo J. Alfaro, Century Tower Building, Floor 2, Office 201 Tel: (507) 395-4335; Fax: (507) 395-4336; Cel.: 6540-2344

E-Mail: sermulsa @cableonda.net

F

Panama City, Republic of Panama, January 2014

Except this type of activities, it had not been given another use to the soils in the project

area until, once transferred by effect of the Canal Treaties, the State assigned to use, as

described in land use.

**SERMUL** 

MANAGEMENT, S.A.

With respect to the area of the disposal of waste, we can say that the direction of flow at

that distance is independent of the state of the tide or atmospheric condition present, that

is to say that there was no decisive influence of the tide in the configuration of the

workflow, or wind, because it has a sustained pattern with a NE direction and JAN. The

current presents a single steering group between SE-jan (20°-80°), and the 60% frequency

current is directed toward the 70th. Later we will go deeper on this topic.

**6.4 Topography** 

The description of the topography of the terrain where it will locate the project indicates

that elevations in meters above sea level range from 0 to 2 meters above sea level in the

lower elevation sites located in the coastal areas of the Caribbean Sea.

6.4.1 Topographic Map

See Annex 2. Topographic map 1:50.000

**6.5** Climate

The climate that is presented in the study area, is determined by the influence of the

oceanic masses, mainly in this case, the Caribbean Sea. The high humidity is an example

of this, determining the properties of temperature of the air masses circulating between

the oceans.

According to the Köppen classification system, of the three (3) Climatic zones that exist

in the Canal Watershed in the project area is considered to be tropical wet climate (AWI),

Avenida Ricardo J. Alfaro, Century Tower Building, Floor 2, Office 201 Tel: (507) 395-4335; Fax: (507) 395-4336; Cel.: 6540-2344 E-Mail: sermulsa @cableonda.net

SERMUL
MANAGEMENT, S.A.
SERVICIOS MÚLTIPLES

" Environmental Impact Study (Category II): " Dredging and waste disposal Project on Telfers Area, Township of Cristóbal, district and province of Colón"

> Page 54

Panama City, Republic of Panama, January 2014

which is characterized by a higher average annual rainfall of 2.500 mm, a summer of three (3) months and an average annual temperature between 24° C and 26° C.

The meteorological features of the area of influence of the project, described for the elements: temperature, precipitation, and wind. This information is useful for establishing basic conditions for the design, construction and operation of the project must have.

Factors that determine the climate

Geographical situation and relief

Oceanography

Meteorology

Climate classification according to W. Copen

Rainfall regime by region

**Pacific Region:** It is characterized by abundant rains, moderate to strong, accompanied by electrical activity that occur especially in afternoon hours. The rainy season starts in the month of May and lasts until November, with the months of September and October the rainiest; within this season is often presented a dry period known as Indian Summer,

between July and August.

The period between December and April is the dry season. The highest rainfall in this region are usually associated with atmospheric systems well organized, such as waves and cyclones tropical depressions, tropical storms and hurricanes), and the ITCZ.

(<u>Http://www.hidromet.com.pa/descripcion\_gen\_clima.html</u>).

<u>Temperatures in Panama</u> respond to the geographical position of the isthmus, whose low latitude places in regions with tropical climate.

Building, Floor 2, Office 201

Avenida Ricardo J. Alfaro, Century Tower Building, Floor 2, Office 201 Tel: (507) 395-4335; Fax: (507) 395-4336; Cel.: 6540-2344 E-Mail: sermulsa @cableonda.net

Panama City, Republic of Panama, January 2014

The most outstanding feature common climate in these regions is the absence of a cold season, a condition which is reflected in the annual difference between the temperature of

the warmest month and the month more fresh. This denotes a great thermal uniformity

between the various months of the year and between one place and another.

In the tropics, the lift is the only factor capable of producing large temperature

differences over short distances between two places, seriously affecting the predominant

thermal uniformity.

**SERMUL** 

MANAGEMENT, S.A.

Weather and Meteorology

**General Information** 

In the last two decades, the weather has been presenting major changes in his behavior,

such is the case, for example, of the more frequent occurrence of phenomena such as El

Niño, and droughts.

**Temperature** 

The temperature is a meteorological element that influences the different atmospheric

processes and in the ecosystem. Extreme temperatures, i.e. the maximum and minimum,

present a variability that depends on atmospheric elements, of the topographic settings

and oceanographic and atmospheric conditions (dry and rainy seasons, cloud cover, wind

direction atmospheric stability, surface temperature of sea water and soil moisture, etc.),

usually the minimum temperature it occurs around the time of sunrise and the maximum

temperature after noon.

The average annual temperature registered is of 26.88°C, with an absolute minimum

temperature that goes up to 18.88°C between the months of November and December,

and an absolute maximum temperature reaching 52.5°C, registered in the months of May

and October. However, the minimum and maximum averages for the year are located at

Avenida Ricardo J. Alfaro, Century Tower Building, Floor 2, Office 201 Tel: (507) 395-4335; Fax: (507) 395-4336; Cel.: 6540-2344 E-Mail: sermulsa @cableonda.net

SERMUL
MANAGEMENT, S.A.
SERVICIOS MÚLTIPLES

" Environmental Impact Study (Category II): " Dredging and waste disposal Project on Telfers Area, Township of Cristóbal, district and province of Colón"

Panama City, Republic of Panama, January 2014

24.55°C and 29.33°C, respectively, which shows a thermal gradient averaged approximately  $\pm 2.4$ °C.

**Precipitation** 

In general, the rainy season is beginning in the month of April and ends in the month of November to December; but is mainly concentrated between the months of October and November.

**Relative humidity** 

In this region, the value of the Relative Humidity, indicates the degree of "saturation" of atmospheric humidity in the air, which is mainly related to the temperature of the air.

Evaporation

In this area the evaporation occurs in every moment and in every type of surface.

Evaporation is conditional upon the following factors:

The temperature: very important factor, being the amount of evaporated water a direct function of the temperature.

• Degree of saturation: the ability of the air to support steam; the evaporation will be faster in a dry air and slower in moist air.

• The wind: the air to move drag the evaporated water and maintains the degree of saturation at low levels, which favors the continuity of the evaporation.

• Evaporation Surface: the higher the evaporative surface area, the greater the evaporation.

• Composition of water: water quality intervenes in the evaporation, if the water is pure, evaporation will be higher; if the water contains solutes evaporation is less comparatively.

SERMUL MANAGEMENT, S.A.

Panama City, Republic of Panama, January 2014

During the occurrence of El Niño episodes of moderate or high intensity, or in the event of a warming of sea water, the temperatures are increased in 2° or 3°C more of

magnitude. On the other hand, when the girl episodes occur or there is a cooling of the

sea, the air temperature decreases depending on the intensity of cooling the temperature

of the sea.

6.6 Hidrology

In the project area will not be affected constant sources of water.

6.6.1 Quality of surface waters

Within the field where the aim is to develop the project, there is no surface water courses,

so this point does not apply, however, to determine the quality of the water in the area of

study, monitoring and analysis physical-chemical and bacteriological samples of sea water

in two points of the project (see annex 7, "Lab Results"). The same is carried out by the

Research Center CIQSA, S.A. (Chemical).

To assess the quality of surface waters, we used the maximum allowable parameters set

out in the "Technical Regulations of the General Direction of Standards and Industrial

Technology of the Ministry of Commerce and Industries DGNTI-COPANIT 35-2000.

Water "Liquid Effluent Discharge directly to bodies and masses of surface and

underground water" and the maximum permissible values according to the "Technical

Regulations of the Panamanian Commission for Industrial and Technical Standards

(COPANIT)".

Physicochemical Quality

Avenida Ricardo J. Alfaro, Century Tower Building, Floor 2, Office 201 Tel: (507) 395-4335; Fax: (507) 395-4336; Cel.: 6540-2344 E-Mail: sermulsa @cableonda.net

Panama City, Republic of Panama, January 2014

To determine the quality of the water on the site, analyzes of the physical and chemical parameters of pH, color, temperature, turbidity, conductivity, total solids, suspended and

dissolved, total hardness, sulphates, nitrates, total phosphorus, BOD5, COD,

hydrocarbons, oils and fats, among others, to the seawater samples taken. (Annex 7)

One of the samples was made of sea water in the buoy 65, the start of the project, and the

other was taken in the buoy 705, middle part of the project.

On the basis of the results obtained in the physio-chemical quality parameters,

corresponding to: pH, total solids, dissolved solids, total suspended solids, chemical

oxygen demand (BOD 5), dissolved oxygen, turbidity, hydrocarbons, oils and fats, are

below the permissible values set out in the Technical Regulation 35-2000 DGNTI-

COPANIT, (within the norm).

Bacteriological quality

The bacteriological analysis of the samples of sea water in the buoy 65, give as a result

that, in both Total Coliforms, Fecal Coliforms, exceeded the standard. In the case of the

sample in the buoy 705, Total Coliforms are exceeded in the norm, while coliforms no.

Because of the alteration and the negative impact of human activities (deforestation,

intensive commercial and port developments, development, pollution by garbage,

dumping of sewage, etc.), can be seen in the results in annex 7, that although many of the

parameters are within the norm, they are very close to the permissible limits, and in the

case of coliforms, in general exceed the norm.

Avenida Ricardo J. Alfaro, Century Tower Building, Floor 2, Office 201 Tel: (507) 395-4335; Fax: (507) 395-4336; Cel.: 6540-2344 E-Mail: sermulsa @cableonda.net



Panama City, Republic of Panama, January 2014

#### **6.6.1.** a. Flow rates (maximum, minimum and average annual)

Within the field where the aim is to develop the project there is no surface water courses, so this point does not apply.

#### 6.6.1. b. Tidal currents and waves

The characterization of a particularly, the hydrodynamics of a coastal area are of importance to understand how the environment, especially when you want to build infrastructure or dredging activities, maintenance or improvements.

#### **Corrientes**

In general terms the Panamanian Caribbean coastal circulation has been little studied, with maps of 1963, which define the general circulation; and note that the surface current in the Panamanian Caribbean is directed toward the East throughout the year, parallel to the coast formed by the against the current of Panama and its speed varies from 0.5 to 1 knots, sometimes reaching 2 knots. Although, I to ocean circulation in the Caribbean Sea can be described with clarity in the study of Abrams *et al.* (1998), where it is estimated that the satellite trajectories of oceanographic buoys show that there are two large regions of ocean gyres. One of them is located to the south of Cuba, and another in the region to the north of Colombia, Panama and Costa Rica, referred to in the literature as the tide of Panama, which is a Sujavey cyclonic rotation (1986), which intensifies in the rainy season affecting coastal dynamics. (Arauz 2012).

#### Site of Dredging

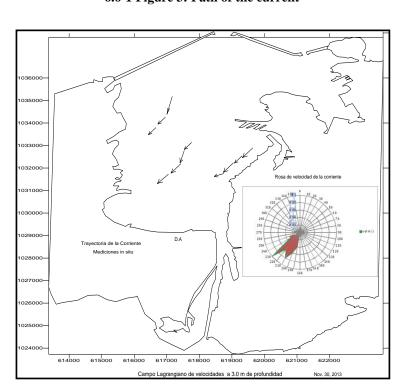
The Lagrangian flows observed in this opportunity in the domestic sector of the Bay, showed values of currents toward the SW-SSW during the sampling period, which represents a discrepancy with the heights and state of tide with the predicted in the table of tide, the flow is directed toward the inner part of the Bay, possibly due to the radiative forcing effect exerted by the wind in the area, together with the weakening of the tidal currents by effect of the breakwaters and little variation in the heights of the tide.



However, it is likely that flows during changes in sea levels and in the face of a weakening of the wind field follow the direction to the fluctuations of this.

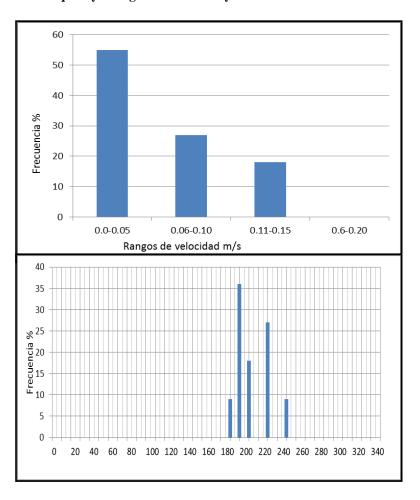
The current intensity ranged between 0.03 m/s to 0.12 m/s, during the measurement period and under the conditions prevailing at the time. In Figure 6.6.1 shows the path of the current.

The frequency histograms of intensity and direction of the currents respectively are shown in figure 6.6.2, it was noted that the 55% the intensity of the current fluctuated in a range of very weak to weak, not greater than 0.05 m/s, while a 27% of the total registration exceeded this value and remained in a range between 0.06- 0.10 m/s. The 18 of the intensity of the current does not exceed the speed of 0.15 m/s. Therefore, the recorded speeds on that site are considered weak. While in the field directional flows were a 36 % toward the SSW, 200° and a 27% toward 1 SW 230°



6.6-1 Figure 3: Path of the current





6.6-2: frequency histograms of intensity and direction of the currents

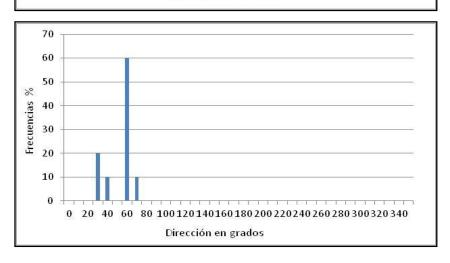
Page 61

#### **Disposal Site**

The pattern of movement is sustained with a NE direction and JAN. The current presents a single steering group between SE-jan (20°-80°), and the 60% frequency current is directed toward the 70th. In the histograms of frequencies of magnitude and direction for the site in question, we note a range of speeds ranging from average intensities of 0.30 m/s to very strong currents greater than 1m/s. The highest frequency of intensity of currents in the range of 0.30-0.40 m/s with a 50% of representativeness, while the

intensity of >1m/s <1.3m/s represents a 20%, another group of strong speeds occur a 10%.

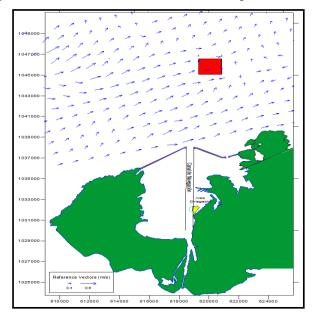
Figure 5 .6-3: frequency histograms of intensity and direction of the currents



Page 62

In summary, the configuration of the workflow modeling is related to the entry of water coming from the West, coastal branch of the undertow of Panama, figure 6.6.4, this branch is directed parallel to the coast following the contour geomorphology of the area toward the East, where the configuration of the coastline and the area available to the project creates changes in the direction and magnitude by defining a flow toward the ENE and NE. The results are consistent with the studies referred to above.

Figure 6.6-4: surface currents modeled in the disposal site. (Arauz, 2013).



Waves

In regard to the waves, it can be noted that, there is a seasonal regime which coincides with the wind regime since these are the enforcers of the waves. In the annual cycle is a bi-modal behavior of the significant wave height (hs) with a more intense between the months of December, January and February (Figure 6.6.5), which is the dry season in the region and a period a little weaker between June, July and August, which is due to the presence of the "Veranillo de San Juan" in the Caribbean. In the month of March presents a first period of decline in the significant wave height (hs) which continues until the months of April and May (Figure 6-6.6), associated with the weakening of the trade winds. The weakest period of significant wave height is between the months of September, October and November (Figure 6-18), which is the period where it occurs in the wet season and where the trade winds reach minimum values in the coastal areas of The maximum and minimum values of significant wave height are the Caribbean. presented in the months of February and October respectively (Figure 6-19). On the coast, the significant wave height does not exceed a more frequent metro and comes from

two directions SW and N (Figure 6.6.7), although the maximum may be experienced by the order of 3 meters in extreme conditions (Arauz 2013).

6.6-5 Figure 7: Annual Cycle of significant height in the Virtual buoy and Panama, Colon

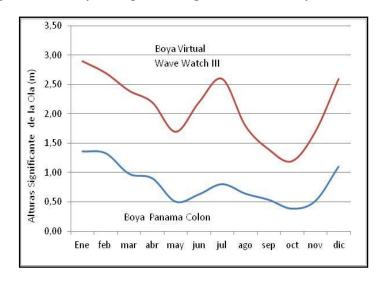


Figure 6.6-6: Rosa of Swell Direction in Point Grid BV Wave Watch III

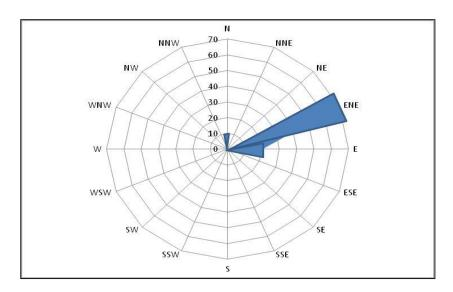
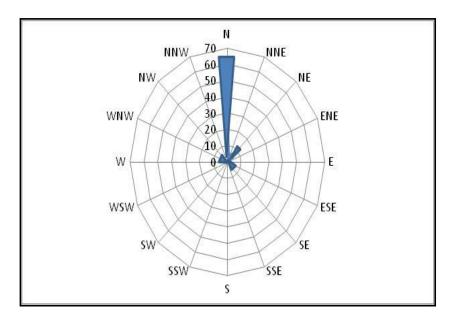


Figure 6.6-7: Rosa of Swell Direction in the buoy Panama-Colon



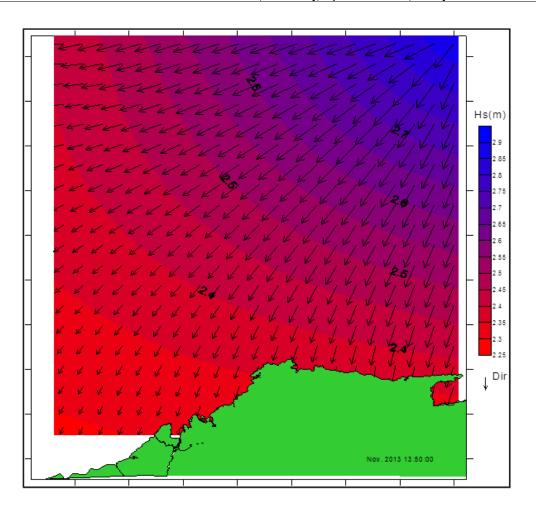
In the buoy close to the coast there is a greater directional dispersion, but North swells are predominant with 65%, followed with waves from the Northeast Southeast 10 %, with a 5% of occurrence as well as the West Northwest.

Page 65

#### Propagation of the wave of deep waters and coastal areas

The scenarios chosen for these simulations correspond to events of wind wave of 3.0 m of significant heights associated with return periods of 20 years that emerged from the analysis of average values between Dec, Jan, Feb, the Virtual Buoy, considering the most unfavorable propagation directions according to the orientation of the coast (Jan and N).

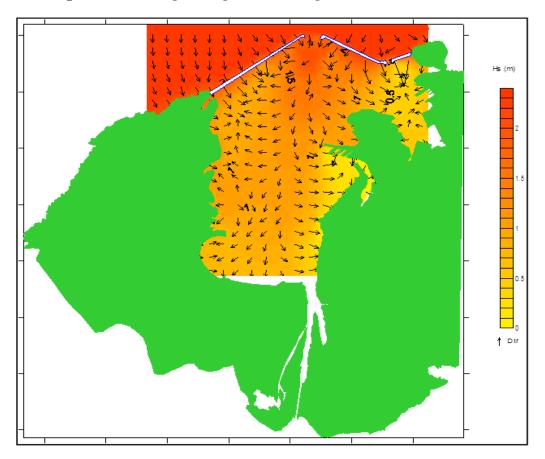
Figure 6.6-8: Average of significant wave height (modeled) (Dec, Jan, Feb, deep waters). (Arauz, 2013).



Page 66

The most significant wave heights (Hs) are located toward the NE. In the quarter DEF the average significant wave height are of the order of 3 m in the region, because it is the dry season and the intertropical convergence zone is located more toward the south, which produces an intensification of the trade winds. Figure 6 presents the transformation of the wave, by refraction; which it propagates toward the coast with significant height of 2.2m from NNE.

Figure 6.6-9: Average of 11 significant wave height (modeled) (Dec, Jan, Feb) local



Page 67

In figure 6.6.9, we can note that the breakwater offers good protection and dissipates the energy of the wave, which is diffracted and enters the Bay with significant height of 2 m. Subsequently, the wave propagates gradually toward the south of the Bay and adopts a direction parallel to the coast in the area of location; that is to say the wave comes from the WNW with a height of not more than 0.5 m.

#### **Tides**

SERMUL MANAGEMENT, S.A. SERVICIOS MÚLTIPLES " Environmental Impact Study (Category II): " Dredging and waste disposal Project on Telfers Area, Township of Cristóbal, district and province of Colón"

Panama City, Republic of Panama, January 2014

The tides are periodic oscillations in sea level resulting from the gravitational attraction exerted by the Moon and the Sun on the Earth in rotation.

In the Panamanian coast Caribbean sector are mixed tides features tending to semi-daily according to the criterion of Coutier F=0.25-1.5.

A mixed semi-daily tide; it is characterized by an inequality in the height of the successive high tides and low tides and their corresponding intervals of time without marked. In general, there are two tidal oscillations (high tides and low tides) daily, becoming, occasionally, in a diurnal oscillation.

In most cases, the tidal ranges between 20 and 30 cm and rarely exceed these values, without ever exceed the 50 cm. In accordance with (Kwiecinski, et al, 1994) the tides in the Caribbean are generally of low amplitude < 0.5m. You have a range of 27cm and the far end of the range is 0.46 m.

Your physical action on the dynamics of the marine environment and the coastline is reduced, that is to say, that these generate low velocities of currents, but as well as the swell is important in the self-regulation of the coastal area.

Dispersion of the plume of sediment

The scenario integrates a barge transport of dredged material sediment loaded as part of the deepening of the navigation channel, the sediment will be silt-clay in its highest percentage, interested in this concentration of suspended material, to study its dispersion marina and, through it, to analyze the possible distribution of displacement of the same.

• The dredger proposal is the suction dredge by drag (hopper) or sing, has a capacity of 2000 m<sup>3</sup>. The suction dredge for drag, is Split type (opening to the east).

Table 6.6-1 modeling scenarios



Panama City, Republic of Panama , January 2014

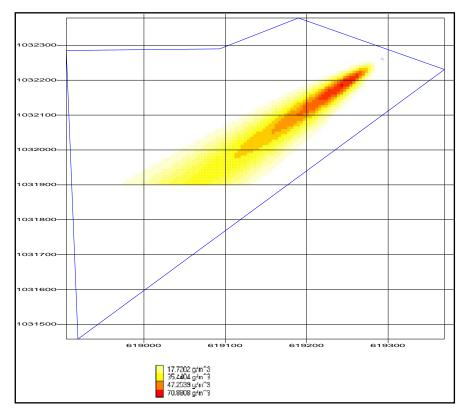
Features		Available Site
reatures		Area dredged
depth of the	4.5 m	4.5 m
output speed of	0,012 m/s	0.12 m/s
concentration of SS in the exit		350 350 mg/l mg/L
output flow of the material	0.37 m <sup>3</sup>	6.6 m <sup>3</sup>
material density	1280 kg/m3	1400 kg/m3
vertical	filling suction	
dredging Yes Depth of	12m	surface
water density	1025 kg/m3	1025 kg/m3

#### Results from the pen of sediments

#### **Dredging Area:**

• Lower values are obtained when you increase the depth of dredging and concentrations are achieved by the order of the natural conditions at distances close to the operation. From there the concentrations decrease to stop be perceptible, (Figure 6.6-10)

6.6-10 Figure 12: Modeling of the pen of sediments. Dredging Area

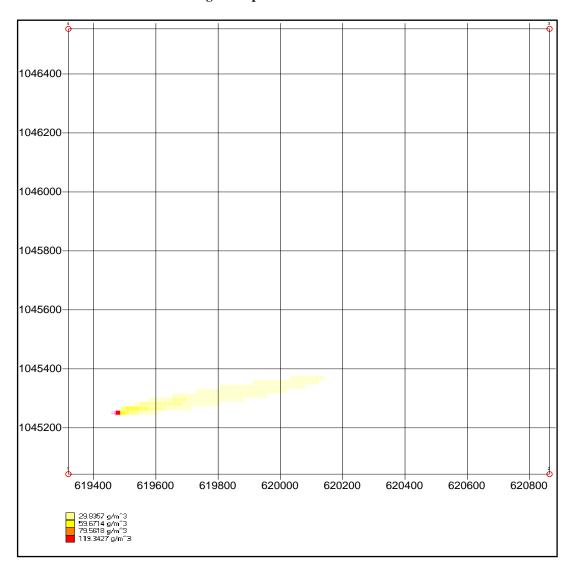


Page 70

L to dredging operation will have no effect on time confined to the area in which it is dredging and that their effect on the resuspension is less at greater depths of dredging. The maximum distance obtained by the model was of 320 m, with a surface concentration of 17 g/m<sup>3</sup>, concentration considered similar to those reported by Kwiecinski B.et al, 1994.

# Disposal Site.

6.6.11: Modeling of the pen of sediments. Area of Provision



The simulation points out, that from the point of emission, the initial concentration of 350 g/m  $^3$  of suspended solids, decreases to 119,342 g/m  $^3$ , with a displacement of 100 m in the X-axis, and 21.0 m on the y axis and the vector represents a distance of 102.18 m (see figure 6.6.11).

**SERMUL MANAGEMENT, S.A.** 

Environmental Impact Study (Category II): " Dredging and waste disposal Project on Telfers Area, Township of Cristóbal, district and province of Colón"

Panama City, Republic of Panama, January 2014

The current sub-inertial tends to export or transport of sediments toward the sector. The modeling in this phase establishes that the initial concentration of suspended solids, decreases to 29 g/m<sup>3</sup>, to the 186.01m. While the concentrations decrease to 12g/m<sup>3</sup> to 674.96 m, which allows you to set the area, it has ability to dissolve at very close distances to the point of discharge and that the initial vertical dispersion is high the 71 % of the spilled material goes to the fund in the point of discharge, which is a condition that favors the system because it reduces the volume of particles in suspension.

6.6.2 Groundwater

There are no wells drilled within the project area. The activities to be developed will

affect groundwater.

6.6.2. a. Characterization of aquifer

Does not apply.

Page

**6.7** Air Quality

The characteristics of the air quality are modified by the presence of sources of pollutants, of which in the project's area of influence, are distinguished only the corresponding to mobile sources of existing landfill and vehicles that circulate in the area

and on the access roads.

**6.7.1** Noise

Now the area is characterized with certain levels of noise on the grounds that the road limits the project is used by heavy equipment transports grain or other goods to the

interior of the country.

However, the direct area of influence of the project will not be affected by noise, since

there is no population and in the case of the animals either.

SERMUL

MANAGEMENT, S.A.

SERVICIOS MÚLTIPLES

" Environmental Impact Study (Category II): " Dredging and waste disposal Project on Telfers Area, Township of Cristóbal, district and province of Colón"

Panama City, Republic of Panama, January 2014

**6.7.2 Smells** 

During the visit in the project area were perceived smells of the existing landfill.

In the area of influence are perceived smells that disturb the environment. Both in the construction phase as in the phase of operation does not provide for the existence of nuisance odors, as due to the characteristics of the project do not constitute sources of bad smells.

**6.8.** Background information on the vulnerability to natural hazards in the area.

There is no evidence of natural hazards that might affect the project.

6.9. Identification of the sites prone to flooding.

There is no evidence of flood risks that might affect the project.

6.10. Identification of the sites prone to erosion and slippage.

There were no sites affected by soil erosion, as both activities of the project will be in the sea.

Panama City, Republic of Panama, January 2014

7. Description of the biological environment

7.1 Characteristics of the flora

Marine Flora

On the Caribbean coast of Panama are reported in the present 4 species of seagrass

(Earle, 1972; Phillips & Menez, 1988; Marshall, 1994; Green & Short, 2003; Averza-

Colamarco & Muñoz in prep.): Thalassia testudfinum, Syringodium filiforme, Halodule

wrightii and Halophila decipiens.

The distance at which you will find the site of the disposal of dredged material does not

seem to provide the right conditions for growth of marine vegetation, well defined. The

samples were not agencies, however this can be linked to the spatial distribution of the

species on the sea bottom.

7.1.1 Characterization of plant, forest inventory (apply forestry techniques

recognized by ANAM)

Does Not Apply

7.1.2 Inventory of exotic species, threatened, endemic and in danger of extinction

It is not observed.

There were no species in danger of extinction or endemic species whose populations may

be affected by the project.

7.1.3 Map of vegetation cover and land use on a scale of 1:20.000

See Annex 2.

Avenida Ricardo J. Alfaro, Century Tower Building, Floor 2, Office 201 Tel: (507) 395-4335; Fax: (507) 395-4336; Cel.: 6540-2344 E-Mail: sermulsa @cableonda.net

SERMUL MANAGEMENT, S.A.

Panama City, Republic of Panama, January 2014

7.2 Characteristics of the Fauna

For the purposes of characterizing the fauna in the project area, the methodology

employed for the conduct of the study, included the collection of secondary information,

field trips and laboratory work. A search was made of secondary information on the

agencies reported for the development of the project. In order to achieve this objective

we reviewed different documentation centers. These may include the Documentation

Center of the Center of Ocean Sciences and Limnology, The Museum of Marine Biology

and Limnology at the University of Panama, the Center for Documentation of the

National Environmental Authority (ANAM), the Library of the Smithsonian Tropical

Research Institute (STRI) and libraries of individual researchers.

The field trip was held on Saturday 30 November 2013. Sediment samples were taken

using a dredge Eckman of 9x9x9 inches in stations located in the area of development of

the project. The samples were placed in plastic bags ziploc bag" type "airtight container

properly labeled for transport to the laboratory.

In the laboratory it was determined the composition of the granulometric fractions of the

samples of sediments with a show of about 250 grams of material collected for then to be

separated using a battery of metal sieves Mark Tyler in sequence 1.00mm 0.500mm

0.250mm; 0,125; and 0,063 mm. The fractions obtained in each of the screens were

weighed in a precision digital scale (0.005g) and expressed as a percentage of the original

sample.

The organic matter content was determined using the method of weight loss by ignition

or incineration, taking approximately 200 grams of wet sediment, dried in an oven Lab

Line Imperial II at 80° C for 48-72 hours until a constant weight. Around 15 grams of

dry sample were incinerated at 550° C for 2 hours in an incinerator Thermolyne 1300

Avenida Ricardo J. Alfaro, Century Tower Building, Floor 2, Office 201 Tel: (507) 395-4335; Fax: (507) 395-4336; Cel.: 6540-2344 E-Mail: sermulsa @cableonda.net

**SERMUL MANAGEMENT, S.A.** 

Environmental Impact Study (Category II): " Dredging and waste disposal Project on Telfers Area, Township of Cristóbal, district and province of Colón"

Panama City, Republic of Panama, January 2014

brand. The difference in weight of the samples were obtained using a precision balance

(0.005 grams).

**Description of the Coastal-Marine Area** 

**Dredging Area** 

The study area is located in the marine area close to Telfers Island in the province of

Colon and consists in the dredging of an area of 295,839.53 m<sup>2</sup> for the adequacy of the

seabed by the construction of a pier. The conditions for the use of the marine area, in

general, are mainly related to maritime and port activities. Due to its location, you can

receive input from freshwater product of the activities and proximity to the Panama

Canal.

In general, all this area receives inputs of sediment or particles in suspension product of

the passage of ships through the locks of Gatún and the consequent contribution of

freshwater the Gatun Lake. Although it does not seem to be a determining factor in

areas very close to these downloads of fresh water, there may be differences in the

salinity gradients given the same operations of the Canal, in addition there may be an

interesting contribution of particles in suspension, which may in turn affect the

composition of benthic fauna.

Area of provision of material

The area of the disposal of dredged material is located approximately 12 kilometers north

of the dredging area, which is within the following area:

Point 1: 0619319E/1045043N;

Point 2: 0620864E/1045043;

Point 3:0620864E/1046553;

Point 4: 0619319E/1046553N.

Tovince of Colon

Panama City, Republic of Panama, January 2014

This area has been assigned by the Panama Maritime Authority to carry out the discharge

of dredged material in the coastal zone.

**MANAGEMENT, S.A.** 

**Marine sediments** 

**SERMUL** 

The bottom of the sea, also known as benthos, is the area that we found from the high tide

line up to the funds of the regions of the ocean. It is in this area where we can find

different types of agencies that generally do not have a great deal of mobility that allows

them to move away from their surrounding environment. Here we find species that live

set or buried.

Between these agencies and the substrate is establishes a relationship that depends on the

nature of the latter; two categories namely: hard and soft substrates. The hard substrates

are formed by rocks and structures built by man, while the soft substrates are elements

that can be moved among themselves; that is to say with respect to the others who are

around you. The reason why the different benthic organisms, settle in a particular

habitat, will be determined in large measure by the various environmental factors that

present, so that the trophic adaptations of a specific species, reflect the performance and

intensity of environmental factors of the environment that adapts and with which it

interacts (Tena, 1996).

The macrobenthos soft funds is a key element in the balance of marine ecosystems; as it

plays a very important role in the ecological processes such as nutrient cycling,

metabolism of contaminants and the dispersion and the collection of particles (Torres,

2008).

The relationship between the distribution of macrobenthos loose funds and the

characteristics of the sediment has been extensively studied (Peres and Picard, 1964;

Gray, 1981; HOFRICHTER, 2004; Sousa et al. (2006). However, in coastal areas, the

SERMUL
MANAGEMENT, S.A.
SERVICIOS MÚLTIPLES

" Environmental Impact Study (Category II): " Dredging and waste disposal Project on Telfers Area, Township of Cristóbal, district and province of Colón"

Panama City, Republic of Panama, January 2014

physical and chemical contaminants in sediments could exert a greater influence on the macrobenthos that the characteristics of the sediments (lercari and Defeo, 2003; Lu, 2005; much *et al*, 2005).

The particle size distribution (grain size) of the soft substrates comprises fragments ranging from a centimeter up to 25 centimeters, gravel, sand, mud and clays (fragments of less than 1 micron). The organic matter found in littoral environments can have an origin in the eroded material or carried by the rivers and estuaries, that is to say, can come from the continents and in other cases it may be the product of primary production within the same aquatic ecosystem. According to Parsons and Seki (1970) cited by (1984), the organic matter that remains unchanged or is not degraded in the water column, is incorporated into the sediment where diagenesis processes. The biological processes that take place in the sediment are of greater magnitude than the chemical processes, such as for example the primary production, respiration and mineralization of the organic matter causing significant changes in the content of oxygen and pH.

Page 78

General characterization of marine sediment in the area of dredging and the disposal site for dredged material.

**Dredging Area** 

The sediment on the site of dredging is characterized by clay silt particles as the dominant particle size fraction. This seems to indicate that there is a certain contribution on the part of the fresh water coming from the passage of ships through the locks, the hydrodynamics of the area and the same terrigenous contribution in the area. The samples indicated percentages higher than 90%.

Grain Size

The particle size indicates a high percentage of particles with a grain size that corresponds to the clayey silt fraction (particles less than .063 mm). This feature seems to indicate a homogeneous structure in surface sediments product terrigenous of the

landslide perhaps natural, hydrodynamics of the area and possible contributions of fresh water from Gatun Lake.

Table 7.2-1 6: Percentages of granulometric fractions obtained from sediment samples collected in the area of dredging

Screen (E1)	Weight thirst	Percentage	Cumulative
>1 mm	4.4	0.88	0.88
0.5-1	3.4	0.68	1.55
Ci 0.250-0.5	3.1	0.62	2.17
0.125-0.250	11.5	2.29	4.46
0.063-0.125	4.8	0.96	5.42
<0,063	474.7	94.58	100
Screen (E2)	Weight thirst	Percentage	Cumulative
>1 mm	7.2	1.45	1.45
0.5-1	10.5	2.11	3.55
Ci 0.250-0.5	5.1	1.02	4.58
0.125-0.250	5.7	1.14	5.72
0.063-0.125	3	0.60	6.32
<0,063	464.8	39.36	100
Screen (E3)	Weight thirst	Percentage	Cumulative
>1 mm	5.6	1.13	1.13
0.5-1	4.5	0.91	2.04
Ci 0.250-0.5	5.6	1.13	3.18
0.125-0.250	14.8	2.99	6.17
0.063-0.125	2.8	0.57	6.74
<0,063	461.1	93.26	100
Sieve (4)	Weight thirst	Percentage	Cumulative
>1 mm	5.6	1.13	1.13
0.5-1	5.1	1.03	2.16
Ci 0.250-0.5	4.1	0.83	2.99
0.125-0.250	12	2.42	5.41
0.063-0.125	9.8	1.98	7.39
<0,063	458.8	80.56	100

Prepared by consultants of SERMUL, S.A.

# Site of the disposal of dredged material

Dominant granulometric fractions are placed inside of the particles with size less than 0,063 mm (silt clay), which can be the result of terrigeno fine material inputs and the hydrodynamics of the area. Although the percentages, in general tend to be lower, seems to be that of natural or artificial, fine sediments are deposited in the area.

Table 7.2-27: Percentages of granulometric fractions reported for the disposal site for dredged material

Screen (E-5)	Weight thirst	Percentage	Cumulative
>1 mm	17.9	3.64	3.64
0.5-1	8.9	1.81	5.44
Ci 0.250-0.5	7.38	1.50	6.94
0.125-0.250	8.6	1.75	8.69
0.063-0.125	10	2.03	10.72
< 0,063	439	89.00	100
Screen (E-6)	Weight thirst	Percentage	Cumulative
>1 mm	22.1	4.49	4.49
0.5-1	9.4	1.91	6.41
Ci 0.250-0.5	56.2	11.43	11.68
0.125-0.250	4.4	0.89	5.64
0.063-0.125	1.6	0.33	19.06
<0,063	398	80.94	100
Screen (E-7)	Weight thirst	Percentage	Cumulative
>1 mm	12	2.43	2.43
0.5-1	5.2	1.05	3.48
Ci 0.250-0.5	5.2	1.05	4.53
0.125-0.250	5.4	1.09	5.63
0.063-0.125	8.1	1.64	7.27
<0,063	458.2	92.73	100
Screen (E-8)	Weight thirst	Percentage	Cumulative
>1 mm	19	3.89	3.89
0.5-1	6.3	1.29	5.18
Ci 0.250-0.5	9	1.84	7.02
0.125-0.250	6.9	1.41	0843
0.063-0.125	9.8	2.01	10.44
< 0,063	437.6	89.56	100

Prepared by consultants of SERMUL, S.A.

#### Organic Matter

The Transformations of organic matter in the sediment surface in low sedimentation rate, such as the marine environment, can be substantial and this will lead to the incorporation of very little organic matter stable, whose slow decomposition does not use all the oxygen combined. In such conditions the physical chemical properties of the medium and its composition remain little affected by long periods (Bordovskiy, 1965, cited by Lanza, 1984). The study area seems to behave according to what is established in the literature for this type of habitat.

The results of the analysis of organic matter for the samples collected in the project area indicate a low percentage of organic matter with 6.82, 7.50, 9.09 and 8.50 per cent for the stations sampled.

#### Percentages of organic matter to the dredging area.

The percentages of organic matter are relatively low showing some concordance with what is presented in the literature according to the parameters established for the sediment reported. In general terms, we expect to find a lesser amount of organic matter as the particle size increases. In the area it can be seen that, in general, the organic matter is kept low indicating active biological processes.

Table 7.2-3 8: Percentages of organic matter obtained in the samples collected in the area of dredging

8 8				
	Sample No. 1	Sample No. 2	Sample No. 3	Sample No. 4
Crucible + shows incinerated	48.5	48.5	48	48.3
Crucible	28	30	28	30
Displays incinerated	20.5	18.5	20	18.3
Percentage of organic matter	6.82	7.50	9.09	8.50

Prepared by consultants of SERMUL, S.A.

#### Percentages of organic matter in the disposal site.



Panama City, Republic of Panama, January 2014

The percentages of organic matter in the disposal site vary from 4.92 percent to 10.43 percent, indicating that there may be a greater activity or that may also be due to contributions from other areas, if the place is used as disposal site material.

Table 7.2-4 9: Percentages of organic matter reported to the disposal site of material

	Sample No. 5	Sample No. 6	Sample No. 7	Sample No. 8
Crucible + shows incinerated	39.7	40.4	39.5	40.6
Crucible	28.1	30.1	28.1	30.1
Displays incinerated	11.6	10.3	11.4	10.5
Percentage of organic matter	4.92	1043	6.56	8.70

Prepared by consultants of SERMUL, S.A.

#### **Marine Fauna**

The marine fauna has been divided into two components: the marine invertebrates and vertebrates. Interestingly, the sediment samples obtained were not in the majority of the stations organisms belonging to these two components, with the exception of the remains of ofiurous and mollusks of the family Arcidae (*Anadara sp.*). Despite this has drawn up a list of species that can be found in both the area of dredging and the disposal site for dredged material.

#### **Invertebrates**

The benthos or seabed has a huge variety of habitats compared with the pelagic environment, since it is a much more diverse benthic population, with a more varied. Within the benthos, diversity is greater in rocky (rich in encrusting and sessile organisms such as cnidarians, sponges, spirited, barnacles,) because of the greater amount of existing micro-habitats in cracks and holes of the rocks, in counterpoint to the seagrass sediments that have populations less diverse.

#### **Dredging Area**

Only two species were found in sediment samples collected, with the exception of a ofiuros (Echinodermata) and to clams of the genus *Anadara*, belonging to the family

Panama City, Republic of Panama , January 2014

Arcidae. The area of dredging may be linked to physical-chemical conditions that have not allowed the establishment of well-defined communities, while at the site of the disposal of dredged material may be subject to the conditions previously raised or a contribution of sediment (if the site is used for this purpose continuously) of other area. The spatial distribution of the organisms also plays an important role in the location of the benthic organisms.

Table 10 7.2-5: 10 Agencies reported for the area of dredging

<b>Cutting Edge</b>	Class	Order	Family	Species
Echinodermata	Ophiuroidea	Ophiurida	Ophiuridae	Ophiura sp.
Mollusca	Bivalvia	Arcoida	Arcidae	Anadara sp.
		Nuculanoida	Nuculanidae	Nuculana sp.
		Ostreoida	Pectinidae	Leptopecten sp.
		Veneroida	Tellinidae	Tellina sp.
		Veneroida	Donacidae	Donax sp.
		Veneroida	Mactridae	Mactra sp.
	Gastropoda		Columbellidae	Anachis sp.
			Fasciolariidae	Latirus sp.
			Rissoinidae	Rissoina sp.
			Scaphandridae	Acteocina sp.
			Terebridae	Terebra sp.
			Turridae	Crassispina sp.

Prepared by consultants of SERMUL, S.A.

#### Area of the disposal of dredged material

Although there were no reported in sediment samples, the literature points out that the arthropods of the class Malacostraca and order Decapoda are the main residents of these areas. To a lesser extent are reported species of echinoderms and Molluscs Cephalopods, bivalves and gastropods.

Table 11 7.2-6 11 Area of the disposal of dredged material

<b>Cutting Edge</b>	Class	Order	Family	Species
Arthropoda	Malacostraca	Decapoda	Calapidae	Hepatus princeps
				Calappa flammea

" Environmental Impact Study (Category II): " Dredging and waste
disposal Project on Telfers Area, Township of Cristóbal, district and
province of Colón"

			Geryonidae	Arenaeus cribarius
			Penaidae	Farfantepenaeus brasiliensis
				Penaeus duorarum
			Portunidae	Callinectes sp.
				Lupella forceps
				Portunus anceps
				Portunus ventralis
			Sicyoniidae	Sicyonia typica
		Stomatopoda	Squillidae	Squilla empua
Echinodermata	Asteoridea	Paxillosida	Astropectinidae	Astropecten articulatus
Mollusca	Bivalvia	Pectinoida	Spondylidae	Spondylus americanus
	Cephalopoda	Teuthida	Loliginidae	Lolliguncula brevis
	Gastropoda	•	Muricidae	Vokesimurex messorius
			Strombidae	Strombus gigas

Prepared by consultants of SERMUL, S.A.

#### **Vertebrates**

The information presented on the vertebrates was the product of the observations made during the field trip, information provided by fishermen and the captain of the boat, in addition to the analysis of the bibliographic information of agencies reported for the area.

#### Fish

The studies that have been developed with respect to the seasonality of the fish in the coastal areas of the Caribbean coast of Panama, indicate to the present, that much of your presence is directly related with environmental variations. As an example, we can mention that the prevailing winds in the North, which are given throughout the summer (December-April), tend to close the mouths of many estuaries, while maintaining the larval stages (which penetrate during November and December) within them, so that they can grow, until the rains come. In that time, they can get out of the estuary, in conjunction with a large amount of material export (which will serve as protection), toward the water affairs, product of the rivers to overflow, by the rains (Averza-Colamarco, personal communication).



Panama City, Republic of Panama, January 2014

Another example is the presence of sardines, herring in the family Clupeidae (*Harengula humeralis*, *Sardinilla Ophistonema oglinum*, *aurita* above *S. anchovia*) in large quantities (in the coastal zone and within the estuaries) and of the Engraulidae family ( *lyolepis lamprotaenia and Anchovy Anchovy*) during the months of May and October (known as the time of calm), determines the presence of a large amount of species of fish, that continue to feed on them Averza-Colamarco (1978, 1993, 1997; Fischer, 1978; Martinez *et al.*, 1994; D'Croz *et al.*, 1999; Fischer, 1978; Carpenter, 2002b).

In the Table 7.2 shows one of the species of fish that at a given moment can be found within the study area: the sabalo real, the great barracuda in the Caribbean, the picudilla, marlin, Liza and the sea bass are some of the species reported in areas close to the area of the development of the project, among others (Fischer 1978, Carpenter 2002b, 2002c; Averza-Colamarco 2001a, 2001b).

Page 85

### **Dredging Area**

Six orders have been reported for the area of dredging, with the agencies of the Order Perciformes as the most representative. Six families represent this order, being the caragangidos (horse mackerel) and the members of the Family Sciaenidae (corvina) that have been reported with three species each.

12 7.2 Fish Species reported for the area of dredging

Order	Family	Species	Common Name
Anguilliformes	Ophichthidae	Scuticaris Bascanichthys	Anguilla
Beloniformes	Belonidae	Timucu Strongylura Tylosurus crocodilus	Needle Green pointer
Clupeiformes	Engraulidae	Lamprotaenia anchovy Lyolepis anchovy	Anchovy Anchovy
Elopiformes	Elopidae	Megalops atlanticus	Sabalo real
Mugiliformes	Mugilidae	Mugil curema	Liza
Perciformes	Carangidae	Caranx latus	Horse mackerel
		Caranx sp.	Horse mackerel

" Environmental Impact Study (Category II): " Dredging and waste
disposal Project on Telfers Area, Township of Cristóbal, district and
province of Colón"

	Trachinotus falcatus	Pompano
Centropomidae	Centropomus undecimalis	Snook
Gerreidae	Eucinostomus gula	Mojarra
	Eucinostomus jonesii	Mojarra
Polynemidae	Oligodon Polydactylus	Bearded
Sciaenidae	Larimus breviceps	Corvina
	Menticirrhus martinicensis	
	Umbrina choroid	Corvina
Sphyraenidae	Sphyraena barracuda	Barracuda
	Sphyrna picudilla	Barracuda small

Prepared by consultants of SERMULSA.

# Site of the disposal of dredged material area of deposit of dredged material

Eight orders are reported to the disposal site for dredged material, as well as being the most conspicuous the order Perciformes.

Table 3 7.2-8: 13 fish species reported for the disposal site for dredged material

Order	Family	Species	Common Name
Batrachoidiformes	Batrachoididae	Porichthys porosissimus	Toadfish
Beloniformes	Exocoetidae	Parexocoetus brachypterus	
Clupeiformes	Clupeidae	Sardinella sp.	Sadina
Elopiformes	Elopidae	Megalops atlanticus	Tarpon
Ophidiiformes	Ophidiidae	Brevibarbe Lepophidium	Congrioperla
Perciformes	Carangidae	Caranx crysos	Cojinoa
		Chloroscombrus chrysurus	Mirror
		Setapinnis Vomer	Horse mackerel
	Gerreidae	Diapterus rhombeus	
		Eucinostomus jonesii	Mojarra
	Lutjanidae	Lutjanus synagris	Snapper
		Rhomboplites aurorubens	Snapper
	Sciaenidae	Cynoscion leiarcchus	Corvina
		Larimus breviceps	Covina bighead
		Menticirrhus martinicensis	Corvina
		Umbrina choroid	Corvina
	Sphyraenidae	Sphyraena barracuda	Barracuda



" Environmental Impact Study (Category II): " Dredging and waste					
disposal Project on Telfers Area, Township of Cristóbal, district and					
province of Colón"					

		Sphyrna picudilla	Barracuda longbill spearfish
Pleuronectiformes	Bothidae	Chittendeni Cyclopsetta	Sole
		Etropus crossotus)	Sole
		Micrurum Syacium	Sole
	Soleidae	Gymnacirus melas	Sole
Scorpaeniformes	Triglidae	Aspersus Prionatus	

Prepared by consultants of SERMUL, S.A.

#### Fauna associated to the Environment Costero-Marino

During the tour of the collection of sediment samples was observed the gull (Larus atricilla), however, it is common to find in coastal species such as the brown pelican (Pelecanus occidentalis) and the tijereta (Fregata magnificens). Marine mammals were observed in the area of dredging or at the site of the disposal of dredged material. It should be noted that although they were not observed. However this is an area where it has been reported the bottlenose dolphin (Tursiops truncatus) during some months of the year. It should be noted that along the Caribbean coast have been reported in addition to four species of sea turtles: leatherback (Dermochelys coriacea), hawksbill (Eretmochelys imbricada), loggerhead (Caretta caretta) and green (Chelonia mydas); however does not currently exist, reports of nesting beaches for sea turtles in the vicinity of the project area.

# 7.2.1 Inventory of exotic species, threatened, endemic and in danger of extinction

An organism can be considered threatened due to different causes such as hunting or irrational exploitation and lack of adaptation among others. A taxon is *Vulnerable* when the best available evidence indicates that it is facing a high risk of extinction in the wild. If the risk is very high is considered to be in danger of extinction according to the categories set out by the International Union for Conservation of Nature (IUCN). The endemic species are those that are confined to a restricted natural area. Of the place, as indigenous but highly restricted in their dispersal.

Panama City, Republic of Panama, January 2014

Within the results obtained during the study, it was not detected in the area for the marine

flora; the presence of alien species, endemic or in danger of extinction.

7.3 Fragile Ecosystems

**SERMUL** 

**MANAGEMENT, S.A.** 

7.3.1 Representativeness of ecosystems

In the area of influence of the project, are not representative ecosystems of significant

ecological importance.

8. DESCRIPTION OF THE SOCIO-ECONOMIC ENVIRONMENT

Through the lifting of field information, the updated information on the socio-economic

characteristics of the communities under study and the existing structures.

In addition, general statistical data were obtained of the township and populated places of

influence of the project.

8.1 Current land use in neighboring sites

The current use of adjoining sites of the project, as mentioned above, the area where the

activity of dredging and material disposal at authorized sites, corresponds to an area

where there are already established companies with operations similar to the project such

as Atlantic Pacific, S.A. (APSA) in the storage of fuel from the Atlantic Coast and the

Panama Canal Authority (ACP), which are neighbors of the area selected in the Telfers

Island.

Avenida Ricardo J. Alfaro, Century Tower Building, Floor 2, Office 201 Tel: (507) 395-4335; Fax: (507) 395-4336; Cel.: 6540-2344

E-Mail: sermulsa @cableonda.net

# 8.2 Characteristics of the Population (Cultural and Educational Level)

#### **Demographic Aspects**

The demographic situation of the area of influence of the project is defined by various aspects that comprise in the first place, the population and its density, and secondly, their masculinity, birth and death rates to determine their population growth.

According to figures from the National Population and Housing Censuses in the year 2010, the province of Colón has a population of 241.728 inhabitants and a population density of 52.9 inhabitants per km<sup>2</sup>. By comparing these figures with those of 2000, when the total population of the province was of 204.208 inhabitants with a population density of 44.6 inhabitants/km<sup>2</sup>, there has been a growth of 37.520 inhabitants in 10 years.

Page 89

Table 8.2-114: population of the Province of Colón: Censuses of 2000 and 2010

Province District District	Surface (Km²) Population Density		Population		nhab./km <sup>2</sup> )
		2000	2010	2000	2010
Colon	4,575.5	204.208	241.728	44.6	52.9
Colon	1.179	206.553	174.059	147.5	175.1
Christop	428.5	37.426	49.422	87.3	115.3
her					

Source: Department of Census and Statistics of the Office of the Comptroller General of the Republic. <u>Panama in figures, the year</u> 2010. Panama, 2013.

The increase in population in the corregimiento of Cristobal is clearly noted in the above table, when comparing the figures of the census of 2000 with regard to the census of 2010. Cristobal shows the highest increase of the population, that in a period of 10 years, the population of this district increased by 22.248 inhabitants, that is to say, more than doubled its population of 1990.

Panama City, Republic of Panama, January 2014

With regard to the occupied dwellings, for 1990 the district of Colon had 34.082 homes. For 2000, their number increased to 42.830, i.e. 8.748 new houses were built. Comparing the corregimiento of Cristobal where the project will be implemented, it should be noted that Cristobal has a higher number of houses. The following table illustrates the situation of the houses in the district of Colon and in the corregimiento under study.

8.2-2: Houses and people, according to the type of housing in the Corregimiento of Christopher.

Type of housing	Housing	People	Average Inhabitants
			By Housing
Individual Housing	10.279	37.506	3.7
Permanent	9.989	36.431	3.7
Semi-permanent	242	872	3.6
Improvised	48	203	4.2
Departure	2.524	7.709	3.1
Room in house in the neighborhood	315	893	2.8
Collective housing	168	3.173	18.9
Local not intended for room	41	96	2.3
People without housing	-	1	-
Victims	-	6	-
Seals	-	32	-

Source: Department of Census and Statistics of the Office of the Comptroller General of the Republic. Preliminary figures of Population and Housing, the Year 2010. Panama, 2013.

#### 8.2.1. Demographics, social and economic.

#### **Index of masculinity**

According to the definition of the Comptroller General of the Republic (*Social Indicators* 1994-98), the Index of masculinity is referred to the relationship between the number of



men and women in a given population, which is expressed as the number of males per 100 females.

The province of Colon the masculinity index according to the census we reflected that in the district of Colon in the year 2000 there is a masculinity for every 100 women of 103.9 while in 2010 decreased by 101.3 having a difference of 2.6%.

The Corregimiento of Cristobal according to the census of 2000- 2010 reflects the index of masculinity for every 100 women in 2000 there was a 103.0, for 2010 has been increased to a 106.8 is 3.8%

At the level of district, Cristobal presented for the year 2000, an increase has been observed in the male population, with a number of 312 men over the total number of women. In 2010 the increase was 1.626 men above the total number of women. This change could occur due to the increase in the number of industries and economic activities that took place in Colon with the process of transfer of the Canal to Panama.

The following table provides more detail of the relationship of the male and female population of the area under study.

16 8.2.1-1: Index of masculinity: 2000 and 2010

District District		Population						<b>Iasculinity</b>
	1990			2000				
	Total	Men	Women	Total	Men	Women	1990	2000
COLON	204.208	104.077	100.131	241.928	123.192	118.736	103.9	101.3
Christopher	37.426	18.990	18.436	49.422	25.524	23.898	103.0	106.8

Source: Department of Census and Statistics of the Office of the Comptroller General of the Republic. Preliminary figures of Population and Housing, the Year 2010. Panama, 2013.

#### Rate of Growth

**SERMUL** 

**MANAGEMENT, S.A.** 

In the Province of Colon in the year 2006 reflected a 28.3% of births, between the years 2007 and 2008 noted a high rate of 70.3% and followed by the 2008-2010 with a birth rate of 59.2%. The General Mortality according to the census of the 2000-2010 reflected to 22.5%, 67.9% and maternal child 3%. Which indicates to us that the growth has been normally to a 55.5%.

Panama City, Republic of Panama, January 2014

8.2.1- 2: Birth rates and mortality of the city of Columbus: 2006-2010

1 City of Colon	Birth C (Bir Aliv	ths	2 Mortality					Natura	al growth <sup>4</sup>	
			General Child Labor Maternal <sup>3</sup>							
Year	Total	5 Rate	Total	5 Rate	Total	6 Rate	Total	6 Rate	Total	Rate
2006	1.051	28.3	14.358	4.4	971	14.8	55	0.8	1.06	15.0
									1	
2007	1.374	37.7	14.775	4.4	972	14.7	40	0.6	778	9.9
2008	1.163	32.6	15.115	4.5	877	12.8	41	0.6	680	6.9
2009	1.030	29.4	15.498	4.5	837	12.2	29	0.4	726	9.0
2010	1.024	29.8	16.542	4.7	910	13.4	41	0.6	973	14.7

**Source:** Department of Census and Statistics of the Office of the Comptroller General of the Republic, 2010 <u>Panama in figures</u>, 2006-2010.

Panama, 2013.

#### Note:

- It refers to the residency of the mother for the births and the late for the deaths.
- 2 Exclude foetal deaths
- 3 Refers to deaths due to complications of pregnancy, childbirth and the puerperium.
- 4 Refers to the difference between birth and death rates.
- 5 By 1.000 inhabitants, based on the estimate of the population by 1 July of the respective year.
- 6 By 1.000 births.

These figures indicate a significant decline in the birth rate of the city of Colón, comparing the total number of births for the year 2006 to 2010 of 28.3 to 29.8 births. Fetal mortality, on the contrary, it has had a decrease of 15 to 14.

Page 92

Finally, the natural growth per year reflected a significant increase, of individuals in 1996 to 2010.

#### Surface and density of population

The population of the district of Colon is very fragmented, the following table shows that there is a population density of 175.1 inhabitants/km<sup>2</sup>.

18 8.2.3: Surface and population density

Province District District	Surface (Km²) Population			Density (in	nhab./km²)
		2000	2010	2000	2010
Colon	4,575.5	204.208	241.728	44.6	52.9
Colon	1.179	174.059	206.553	147.5	175.1
Christopher	428.5	37.426	49.422	87.3	115.3

Source: Department of Census and Statistics of the Office of the Comptroller General of the Republic. <u>Panama in figures, the year 2010</u>. Panama, 2013.

# 8.2.2. Index of employment and other similar to provide relevant information on the quality of life of the affected communities.

#### **Economic distribution of the population**

The socio-economic situation of the population for this study (Table 8.2.2-1), has been determined by both the labor indicators such as the presence of basic public services with the district of Colon.

10 & 2 2-1. Indicators of Work

Province District District	Population					
	Total	Ві	ısy	Unoccupied	Not Economically Active	
		In agricultural activities	In other sectors of the economy			
Colon	90.769	6.085	_	9.648	90.865	
Colon	79.001	1.676		8.664	76.609	
Cristobal	18.467	150		2.244	18.073	

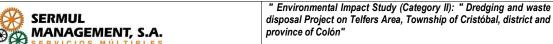
Source: Department of Census and Statistics of the Office of the Comptroller General of the Republic. National Population and Housing Censuses, Year 2010. Panama, 2013.

The indicators that appear in the table 8.2.2-1 include the total population of the province of Colon, the population of the district of Colon and the population of the corregimiento of Cristóbal where you will find the site of the proposed project.

The table presents three distinct groups of the population and whose definitions are given by the Comptroller General of the Republic:

#### 1) **Population:** includes persons who:

a) Have an occupation or paid work in money or in kind, during the reference period;



b) Work on a regular basis in a business or company of a member of his own family, during 15 hours or more, even when you do not receive a wage or salary (Family Worker);

c) Have a fixed occupation remunerated, but do not put any day of the reference period by a transient circumstance: due to an illness or accident; by conflict; for temporary interruption of work or due to bad weather or breakdowns in machinery; to be in use of your holiday, permit or license.

#### 2) **Unemployed population:** includes people who:

- a) They had no occupation or job during the reference week of the survey, but had worked before and were looking for employment;
- b) Had worked or were looking for their first job in the reference week.
- c) They were not looking for a job in the reference week, but sought work three months prior to the survey;

d) They were not looking for a job in the reference week, but have sought work before and are waiting for news;

e) They were not looking for a job in the reference week, but claim that it is impossible to find a job.

3) **Population Not Economically Active**: includes housewives and other categories such as students, people who do not work and do not seek employment, retirees, pensioners, rentiers and withdrawn. Within the population not economically active noted the definition of "housewife", which it considers as such to the person who is exclusively dedicated to the care of your own home and do not receive retirement, pension, nor is RENTIER.

- Table 8.2.2-2 conclusions such as the following:
- The district of Colon holds the largest population of the province of Colon, equivalent to 85% of the total of the province.

Panama City, Republic of Panama, January 2014

- The Corregimiento of Cristobal where the project will be developed, has a greater amount of population.
- The secondary sector and the tertiary sector of the economy has the largest number of people employed in the province, in the district and in the two districts.
- The unemployed population is relatively low. The population not economically active, for its part, reported significant figures, although you must take into account the groups that compose it (see definition).

20 8.2.2-2: Social and Economic Indicators: Census 2010

Province and District	Average number of inhabitant s per housing	Median age of the population	Average number of years approved (highest grade approved	Percenta ge of the populatio n was illiterate (10 and over)	Percentage of unemploye d (populatio n 10 years and over)	Median monthly income of the population aged 10 years and over)	Median monthly income in the home
Colon	3.7	25	8.7	2.50	9.61	406.0	550.0
Colon	3.7	25	9.0	1.83	9.88	419.0	602.0

Source: Department of Census and Statistics of the Office of the Comptroller General of the Republic. <u>National Population and Housing Censuses</u>, Year 2010.

With the purpose of obtaining a complete vision of the social and economic situation in which is the population of the province of Colon, specifically the district of

Colon, which is the responsibility of the present study, it is necessary to examine the indicators described above.

The indicators are defined by averages, percentages, and medium-sized enterprises of different aspects such as: inhabitants per housing, level of education, degree of illiteracy, levels of unemployed population and finally levels of monthly income. The above table you can obtain the following conclusions:



- The average number of inhabitants per housing unit, both in the province and in the district of Colon, is 3.7. This means that the average number of families that reside in the region do not live in overcrowded conditions.
- The median of the population is between 23 years for the province and 24 years for the district of Colon. This leads to the fact that this area of the Republic consists of a young population, with a supply of labor for investment projects.
- With regard to the average number of years of school approved, it is noted that the residents of the province have 8.7 years of schooling and the district have 9.0 years. These numbers mean that the population has completed at least six years of primary school and have come to the end between one and two years of basic cycle.
- In attention to the level of illiteracy, statistics indicate that in the province of Colon the percentage of illiterate people is 2.50, while the district the percentage falls to 1.83. Despite the fact that the percentages presented are low, you can still find the illiterate population in the region, which is a potential problem in relation to the obtaining jobs.
- In relation to the percentage of unemployed in the province, is 9.61% across the province, on the other hand, in the district the 9.88% is also unoccupied. To observe these percentages, it is concluded that the unemployment of Colon is not so high and that the increasing opening of labor markets in the region is able to absorb the labor potential.
- In response to the figures presented in the median monthly income of the population, is that the income of the province is of B/. 406.00 and B/. 419.00, meaning this, that incomes have increased in the past 10 years. However, we must not lose sight of the fact that this figure is only a medium, which means that certain sectors may be receiving income much higher or lower.
- The median monthly income in the home of the province is of B/. 550.00 and the district of B/.602.00. With these figures can be perceived that the income of the inhabitants of Colon is quite acceptable, but as specified in the previous paragraph,

SERMUL

MANAGEMENT, S.A.

SERVICIOS MULTIPLES

Panama City, Republic of Panama, January 2014

these figures are presented as median and you cannot determine other income higher

or lower.

For the support of the movement of the ports, there is a concession located in the Telfers

Island (now connected to the mainland), operated by the Petroport, S.A., a local company

supplier of liquefied gas, occupying an area of 10.4 hectares near the pier 16 at the port of

Cristobal. Its facilities include 12 tanks with a total capacity of 1.44 million gallons of

fuel. This fuel is intended to supply ships at Pier 16 and to export to other markets.

Are the areas of industrial use related to the operation of the Canal, specifically the

Industrial Division of the Atlantic, located at Gatun. In addition, there is an area of light

industry in the Processing Zone of Davis and in development plans another area next in

Davis, who will be dedicated to the development of software and computer equipment.

The UABR, former of the Interoceanic Region Authority (ARI), is promoting projects of

port development and maritime services in the area of Mindi and eco-tourism projects in

the old Fort Sherman, west of the Panama Canal.

There is a concession to the company APSA - Gatun to operate oil terminals in the area

of Mount Hope. The company also operates terminals oil tankers in the Pacific. At Gatun

features 30 fuel storage tanks with a total capacity of 1, 207.000 barrels. The operation of

receipt and dispatch of fuel is carried out in the spring 16 of the port of Cristobal.

In the tourism sector also runs major projects, the conversion of the premises of the

School of the Americas in a tourist complex of 8.5 hectares, projected on the banks of the

Gatun Lake and that counts with 306 rooms, marina and 17 units of time. The hotel is

operated by the international chain Sol-Melia.

Avenida Ricardo J. Alfaro, Century Tower Building, Floor 2, Office 201 Tel: (507) 395-4335; Fax: (507) 395-4336; Cel.: 6540-2344 E-Mail: sermulsa @cableonda.net

Panama City, Republic of Panama, January 2014

Within the economic activities that are developed in the district, include those associated with the Colon Free Zone (ZLC), with its commercial and industrial activity of storage, processing and re-export, including textiles, leather, plastics technology, jewelry, and

treatment of many raw materials.

As part of this Free Zone, are also important financial and banking activities, the

activities of transport, both by their movement as for its territorial expression, as they

occupy important areas of the Project.

The commercial activity of the Colon Free Zone, generates approximately 8.000 jobs and

trade above the B/6.0 billion a year. The jobs in this area are characterized by medium

and high wages.

The strong commercial movement generates, in turn, an important flow of commercial

vehicles (trucks and trailers) and in the same way, an important flow of passengers to the

Free Zone.

Land Transport Terminal, in the area of Bamboo Lane, generates an average of 1.750

operations of arrival and departure of buses and 60.500 passengers per day.

The port of Cristobal, which serves especially to the Free Zone and its areas of older tank

located in the area of France Field, generates a moderate traffic volume, reaching a

movement of containers in 1999, of 69.510 units, of which approximately 54%

corresponded to landings and the remaining 46% of shipments. The port of Cristobal in

conjunction with the Port of Balboa in the Pacific Ocean, are part of a concession

operated by a new company, Panama Ports Company, S.A., a subsidiary of Hutchison

Port Holding Ltd., which it expects to operate 900.000 TEU's per year.

The Port of Manzanillo, operated by Manzanillo International Terminal Panama, S.A.

(MIT), which is in the process of expansion, has estimated a movement of containers for



Panama City, Republic of Panama, January 2014

the year 2000 more than one million Teus. In 1999 the movement of containers totaled 536.040 units, including embarked and disembarked (Table D.4.9).

In addition, operating concessions for the ports of Coco Solo and Colon Container Terminal (CCT), operated by the shipping company Evergreen, which are expected to have an operation more than 2 million TEU's for the year 2002. The granting of CST is the largest and occupies an area of 24 hectares, and includes areas for transshipment, storage and handling of containers

#### Demographics, social and economic

The demographic, social and economic data are presented in tables shown previously, according to what is established by the Directorate for Statistics and Census of the Comptroller General of the Republic.

# **Demographic Characteristics**

#### Under provincial, district, of the township and populated place

The province of Colon, according to figures from the 2010 census, it has a surface area of 4,575.5 km<sup>2</sup>, of which has a total estimated population of 241.728 inhabitants. Its density is estimated at 52.9 inhabitants per km<sup>2</sup>.

21 8.2.3: Land Area, Population and Density of the population of the Republic according to province, district and township: Census 2010

Province, District, Township	Area (Km <sup>2</sup> )	Population	Density (inhabitants/km <sup>2</sup> )
Colon	4,575.5		52.9
	1.179 241.728	206.553	175.1
Cristobal Colon	428,549.422		115.3

Source: Province of Panama and its statistics. 2010. The Comptroller General of the Republic

With regard to the number of women and men of the district was estimated in the 2000 of 118.736 123.192 men and women, for 2010 in the township was of 23.898 25.524 men and women. See Table 8.2.1-1.

Panama City, Republic of Panama, January 2014

8. 2.3 **Index of mortality and morbidity** 

Does not apply to EsIA Category II.

**MANAGEMENT, S.A.** 

8.2.4 **Employment Index** 

**SERMUL** 

In the province of Colon, according to the 2010 Census, 65.2% of the population is

actively engaged, and 38.1% are engaged in informal work and a 9.4% is unoccupied.

8.2.5 Equipment, services, infrastructure and economic activities

The province of Colon has services of entities and private companies the same offer

services to the population for the well-being of the same, in addition have the

infrastructure of all kinds within the Cristobal is noted houses of blocks, houses with the

basis of block and the top of wood, the streets are paved and concrete. In terms of

economic activities have the port system in Latin America, is located in the Atlantic

entrance to the Panama Canal. This port system located in the Colon is formed by: Colon

Container Terminal (owned by Evergreen), Manzanillo International Terminal (operated

by Stevedoring Services of America), Panama Port Terminal (Administered by

Hutchinson Whampoa) and Colon Port Terminal. Today the city has two new cruise

ports, these are: Colon 2000 and the pier of the port of Cristobal.

**Transport and communications** 

There is access to public transport and the selective so prevalent in the area.

Avenida Ricardo J. Alfaro, Century Tower Building, Floor 2, Office 201 Tel: (507) 395-4335; Fax: (507) 395-4336; Cel.: 6540-2344

E-Mail: sermulsa @cableonda.net

Panama City, Republic of Panama, January 2014

Aqueducts

**SERMUL** 

**MANAGEMENT, S.A.** 

Currently, in the city of Colon and the surrounding area, including the community of

Sabanitas, the management system of the wastewater consists basically in the sanitary

sewer of the I.D.A.A.N. and primary systems of septic tanks and Imhoff.

The sanitation coverage in regard to the disposal of excreta and wastewater for the

province of Colon is high, at the provincial level only 4.77 % of the dwellings are not a

solution to health care. In the urban areas of the district of Colon, except in the Barrio

Sur, which is the percentage of houses without facilities for sanitary disposal of excreta is

below the average of the province, on the contrary in the rural districts the percentage of

houses without coverage is relatively high.

The responsibility of the sanitation of the excreted and wastewater in urban areas is the

responsibility of the I.D.A.A.N., sewer systems are built by the own I.D.A.A.N. or by

private companies that develop projects of residential, commercial and industrial

applications such as part of the projects, which are then transferred to the I.D.A.A.N.

The rural areas are served by the Ministry of Health directly or through the bread on the

table, see 8.2.4-1The percentage of houses without health services.

22 8.2.5-1: sanitation coverage in the Province and Districts of Colon

Province, District, Township	N° Homes	Without Health Service	%
Colon	63.502	1.686	2.7%
Colon	55.069	879	15.9%
Cristobal	12.164	113	9.4%

Source: Department of Census and Statistics of the Office of the Comptroller General of the Nation. (Censuses of population and housing, 2010)

> Page 102

SERMUL MANAGEMENT, S.A. SERVICIOS MÚLTIPLES

Panama City, Republic of Panama, January 2014

Currently, in the city of Colón and its surroundings, including the communities of

Sabanitas, Cativa, Puerto Pilon, Villa Alondra and Cristobal, the management system of

the wastewater consists basically in the sanitary sewer system and primary treatment in

septic tanks and percolation Imhoff and seagrass beds.

**Electricity** 

In the community there is electricity that comes from the Company of distributor Elektra

Noreste, S.A.

**Religious centers** 

There is no header in the religious centers Catholic, evangelical and Protestant, Jehovah's

Witnesses, and others.

The predominant productive activities

The predominant productive activity of the community is oriented toward commercial,

industrial, transport, storage.

8.3 local perceptions about the project, work or activity (through the

Citizen Participation Plan).

In this section, special emphasis is placed on the results obtained through the application

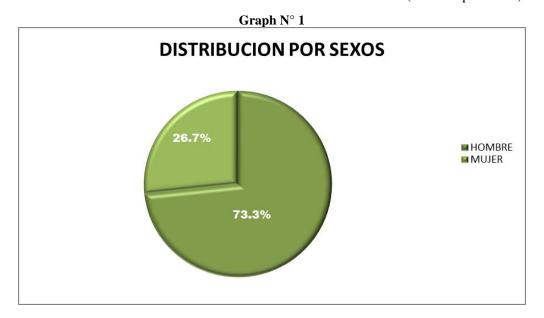
of the technique of citizen participation. The consultant team, conducted a working visit

to the site or project's area of influence. These were developed during the day 29 of

November of 2013.

Avenida Ricardo J. Alfaro, Century Tower Building, Floor 2, Office 201 Tel: (507) 395-4335; Fax: (507) 395-4336; Cel.: 6540-2344 E-Mail: sermulsa @cableonda.net

Detailed that the distribution of men and women in the population analyzed in Cristobal, is distributed between the 73.3% for men and 26.7% for women. (See Graph No. 1).



Page 103

Table 8.3-1: 23 Years of residence of respondents

Years of residence	Quantity
3	3
5-9	5
13-15	4
20-26	3
Total	15

Prepared by Consultant. 2013

The residence time of the inhabitants in the Corregimiento of Cristobal is notorious due to the increase in the last 5-9 years of residence, which reflects the 5% of the inhabitants, determining between 13-15 years of residence with a 4%, then with a 3% between 3 years and 3% in the last of 20-26 years of residence in the district.

Panama City, Republic of Panama, January 2014

# 4 8.3-2: Main occupations of the inhabitants of the corregimiento of Cristobal.

Main Occupations	Quantity
Seller	2
Secretariat	2
Adjutant General	1
Operator	1
Dispatcher	1
Soldering Iron	1
Work	1
Maintenance	1
Heavy Equipment	1
Retired	1
Dependent	1
Carrier	1
Dock worker	1
Total	15

Prepared by the consultant. 2013.

In terms of the occupations it is notable that the 2% of the population surveyed is dedicated to sales, followed by a 2% to jobs in offices and 11% in other miscellaneous activities.

#### **Opinion of the Respondents:**

The 100% of the inhabitants have expressed that if they are in accordance with the project, because it will provide jobs, will bring prosperity for the communities, will join the company's workforce and improve the economy of the population.

Observations of the pollster:



Panama City, Republic of Panama , January 2014

- The Community is distant to the project.
- The inhabitants are interested in the welfare of the community.
- The community is with optimism with respect to the project.
- Within the Community are leaders.
- The residents who have to take care of the environment.

# 8.4 Historical Sites, Archaeological and Cultural declared

Does not apply to this project.

# 8.5 Description of the Landscape

The landscape within the area of the project, corresponds to a landscape of the marine area of the Caribbean Sea.

Page 105

# 9.0 IDENTIFICATION OF SPECIFIC ENVIRONMENTAL AND SOCIAL IMPACTS

The project is made up of two areas located in the marine area of the Caribbean Sea, a site of dredging and disposal. The dredging site occupies approximately 295,839.53 m<sup>2</sup> (38.95 hectares) and the provision about 225 hectares, for a total of 254.58 hectares of the project area. On these sites, will be carried out all of the planned activities, both for the construction phase to the operation phase.

# 9.1 Analysis of the Environmental Situation (Baseline) in comparison with the expected environmental transformations.

SERMUL MANAGEMENT, S.A.

Panama City, Republic of Panama, January 2014

For the present study shall be the identification and qualitative assessment of the potential impacts both positive and negative effects on the construction and operation phases of the project, on the different components of the environment, indicating under criteria also

qualitative criteria and on the experience of those of greater or lesser significance.

The identification of the environmental impacts allows you to predict the environmental

effects that will be given in each of the environmental components, which will result in a

design of specific measures through its application, will minimize the negative

environmental impacts or encourage the positive. The project shall comply with the

requirements of forced withdrawal between batches with other projects.

9.2. Identification of specific environmental impacts, their character,

degree of disturbance, environmental importance, risk of

occurrence, extent of the area, duration and reversibility between

other

The identification and assessment of impacts is developed through the comparative

analysis of the current status of the elements of the components of the environment that

have been described, characterized and analyzed with the potential alterations that will be

presented on the attributes of those elements during the execution of the project, which is

listed in the description of the project.

The methodological steps followed for the identification, prediction, analysis, assessment

and organization of impacts are the following:

Identification of potential sources of impact

Identification and description of potential impacts and affected components, and

Rating and Ranking of impacts.

The following table illustrates the foregoing:

Avenida Ricardo J. Alfaro, Century Tower Building, Floor 2, Office 201 Tel: (507) 395-4335; Fax: (507) 395-4336; Cel.: 6540-2344 E-Mail: sermulsa @cableonda.net

Panama City, Republic of Panama , January 2014

5 9.2-1: Identification and description of Potential Impacts

9.2-1: Identification and description of Fotential Impacts				
Environmental component	Code	Potential Impact	Description	
Oceanography	OC-1	Resuspension of sediments and turbidity	During the dredging and discharge of dredged material bottom sediments are mechanically removed and suspended in the water column. Heavier sediments quickly settle, but the fine sediments, clays and silts remain in suspension and these are transported by the currents and swells covering large areas and generating turbidity, and increasing the concentration of suspended solids, surpassing the natural condition.	
	OC-2	Changes to the bathymetry of the area dredged and download zone	The alterations of the seafloor topography causes an increase of the depths of the channels generating changes in the cross-sectional, longitudinal profiles and formation of dunes or promontories can modify the flow pattern of the affected area.	
	OC-3	Alteration in the hydrodynamics	This impact occurs with increasing depth and formations of channels and training of Promontories	
Marine and Coastal Resources	RMC-1	Changes in the quality of the sea water in the area of dredging and disposal site material	During the process of dredging occurs a resuspension of particles that negatively affect the quality of the sea water, increasing the turbidity and consequently to benthic and pelagic species. At the site of dredging, the contribution of new material also creates a temporary increase in turbidity, altering the quality of the water in the area.	
	RMC-2	Damage to the bodies of the fund	The dredging removes the agencies associated with the Fund, especially to benthic species of little displacement. At the site of the disposal of dredged material occurs a peculiar situation as the new material to be incorporated into the substrate and "fall" on the bodies of the area may directly affect species, especially the sessile.	

Panama City, Republic of Panama, January 2014

Environmental component	Code	Potential Impact	Description
	RMC-3	Alteration of the benthic habitat in the area of dredging and disposal site material	In the area of dredging the material or the bottom sediment will be removed, completely eliminating the existing habitats, habitat alteration carried, regardless of the animals who are residents of the same. In the disposal site of the material, the habitat is covered by new sediments, which directly affects the morphology of the benthos, depending on the volume of downloaded material.
	RMC-4	Affectation to pelagic organisms	The anthropogenic activities affect to a greater or lesser degree pelagic organisms. During the dredging these tend to move to areas of lots of activity, while at the site of the disposal of material can be affected by the mechanical action of particulates which alter their environment
Socio-economic	SE-1	Employment Generation	Will consist in the working places that can generate the activity of dredging and disposal.
	SE-2	Risk of accidents	Would consist in the possibility of a worker suffering a certain damage resulting from their work activity. Are considered diseases, diseases or injuries with reason or on the occasion of the work.

wing

Page 108

The process of qualifying impacts is developed from the analysis of the following aspects:

- The characteristics and activities of the project,
- The elements identified in the area of influence of each environmental component,
- The potential sources of impact (actions associated with project activities) in each sector identified,
- Environmental protection measures referred to by the project itself.

The environmental rating of impacts (ISC) is a tool that facilitates the ranking of impacts, in order to prioritize and plan the implementation of mitigation measures, compensation or restoration.

Panama City, Republic of Panama , January 2014

The definition, range and rating for each of these parameters is presented below:

26 9.2-2: Criteria for Evaluation of impacts

Parameter	Definition	Qualificati on	
Ca= Character	Defines if the action is beneficial or positive (+) or negative (-), or neutral	Negative Positive Neutral	-1 +1 0
RO= Risk of occurrence	Describes the probability that the impact is likely to occur during the life of the project.	Very Likely Likely Unlikely	1 0.9 - 0.5 0.4 - 0.1
GP= degree of disturbance	Expresses the degree of intervention on the environmental component.	Important Regular Low	3 2 1
E= Extension	Defines the area affected by the impact, with respect to its spatial representation.	Wide (AII) Media (AID) The Project Area (Local)	3 2 1
Du= Duration	Evaluates the time period during which the impact will be felt or resentful.	Permanent (> 5 years) Media (5 years - 1 years) Short (<1 year)	3 2 1
Re= Reversibility	Evaluates the capacity that has the effect of be reversed naturally or through actions considered in the project.	Irreversible Partially reversible Reversible	3 2 1
IA = Environmental Importance	Defines the importance of the environmental element that can be affected, from the point of view of their quality	High Media Low	3 2 1

The CAI calculations for each environmental element, are made in arrays.

# **Identification of Environmental Impacts**

### **Environmental Components**

The elements of the environment potentially affected by the execution of works and actions of the project, are the following:

# Physical natural environment

SERMUL

MANAGEMENT, S.A.

SERVICIOS MÚLTIPLES

" Environmental Impact Study (Category II): " Dredging and waste disposal Project on Telfers Area, Township of Cristóbal, district and province of Colón"

Panama City, Republic of Panama , January 2014

It is considered the Air, and the earth (ground)

**Natural biotic environment** 

It has been considered in this EsIA the component of the fauna, the flora in the project

area is low to zero practically.

Socio-economic and cultural environment

This component includes the population and employment (Welfare and Human Health)

The qualification of the impacts generated by the Project Navigation Channel Dredging

and Areas of handling and disposal of dredged material.

The following describes those environmental impacts identified for each impact

identified, a distinction is made between those generated during the construction phase

with respect to those that will occur during the operation stage.

Oceanography

OC-1 resuspension of sediments and turbidity

**Construction phase** 

This impact is related to the physical changes on the quality of the water, during the

navigation channel dredging, dock) and the discharge of dredged material at the disposal

site. At this stage, the marine sediments will be removed using a dredge, which can lead

to the suspension and dispersion of particles at the site of dredging and disposal.

The sediment generated an increase in the turbidity, associated with this last. The results

of the modeling of the plume of sediment produced by Arauz (2013), indicate that the

concentration of the material in the water column decreases with distance and does not

exceed 320 m from the place you are dredging. Similarly, the concentration of suspended

Avenida Ricardo J. Alfaro, Century Tower Building, Floor 2, Office 201 Tel: (507) 395-4335; Fax: (507) 395-4336; Cel.: 6540-2344 E-Mail: sermulsa @cableonda.net SERMUL

MANAGEMENT, S.A.

SERVICIOS MÚLTIPLES

" Environmental Impact Study (Category II): " Dredging and waste disposal Project on Telfers Area, Township of Cristóbal, district and province of Colón"

Panama City, Republic of Panama, January 2014

material decreases vertically toward the surface is almost normal concentrations on the order of 17 g/m3 of the dredging site.

While in the disposal site 1 to simulation points out, that from the point of emission, the initial concentration of 350 g/m <sup>3</sup> of suspended solids, decreases to 119,342 g/m <sup>3</sup>, with a displacement of 100 m in the X-axis, and 21.0 m on the y axis and the vector represents a distance of 102.18 m, is dispersed progressively the pen of turbidity to suspended solids concentrations in the order of 12g/m <sup>3</sup> to 674.96 m, which allows you to set the area, it has ability to dissolve at very close distances to the point of discharge and that the initial vertical dispersion is high, around Of the 71 % of the spilled material goes to the fund in the point of discharge, which is a condition that favors the system because it reduces the volume of particles in suspension.

In addition, considering that the area is of use maritime and port and that the area of provision is in the open sea, the marine sediment resuspension alterations and increased turbidity, is of minor importance during this stage, with a value of Environmental Impact Rating, CAI= 13 May, the effects are reversible, local and average duration.

**Operation Phase.** 

During this stage the operations of dredging and disposal are maintenance of the measurements to ensure safety to navigation and maneuverability; therefore the volumes of dredged material will be lower, consequently reducing the load of suspended solids to the surface and reduces the distance from the pen of turbidity. Therefore, it is of minor importance during this stage, with a score value of Environmental Impact, CAI= -10.5, the effects are reversible, local and average duration.

OC-2 Changes in the bathymetry of the area dredged and download zone Construction phase



Panama City, Republic of Panama , January 2014

The activities of dredging and dumping at sea changes in the seabed. The first increases the depth to 2 m from the current depth of the channel navigation and maneuverability. Meanwhile, the second tends to create small promontories, due to the vertical dispersion is high and that the 71% of the material is placed next to the landfill site, according to the model (Arauz 2013). The provision will decrease the depth to a 1.09 m (Arauz 2013), although the difference was not statistically significant, due to the volume of the new material incorporated, until it reaches a new equilibrium bathymetric, which by the existing depth and by the physical characteristics and dynamics, speeds of strong to very strong current subcontinental and volumetric and temporal average duration, the system will have the capacity to absorb, erode and rearrange the sediments; allowing the coastal navigation and height.

The changes to the bathymetry of the dredging improves the navigability and maneuverability for the Port area making it more competitive and more safe for navigation; which is a positive aspect; however, this impact extends beyond the stage of construction, since it is necessary to continue with dredging newspapers in the areas of the dock and the navigation channel to conserve an optimal timing to maintain viable the work. Therefore, the qualification of impact during this stage is of the order of CAI= - 18.0, of moderate importance, of local extension.

**Operation Phase.** 

After the construction phase of the depth will not be increased by dredging because that is the dimension set to ensure the navigation and maneuverability in the precincts of the port; so that the fill and extension of the breakwater we find ourselves with a seabed and a geomorphology stable. Therefore, there are no changes at this stage. These changes are permanent because the same substrate has been modified by the activities carried out during the construction process. The impact is of minor importance CAI= -14.0, a local extension of low intensity.



Panama City, Republic of Panama , January 2014

OC-3 alteration in the hydrodynamics

**Construction phase** 

The hydrodynamic impact assessment is based on the numerical modeling carried out for

the project described in the baseline developed for the alternatives of this. How it was

possible to observe the subliminal current, coastal branch of the against the current of

Panama has very little or almost no impact in the area of dredging because it is a flow

essentially parallel to the coast; therefore, this component will not be affected by the

project, the same is not changed.

With regard to the effect that can generate the dredging of 2.4 million m<sup>3</sup>, in order to

carry out the depth of the channel and maneuvers to -14 m, will increase by 2 m depth

will affect in a despicable the tidal regime. The internal circulation depends almost

entirely on the wind regime more than the tide and taking into account that the project

will not reduce the tidal prism, it can be said that; the difference in water level q enters,

induces the entry and exit of flows to the Bay along the tidal cycles. Therefore, the

volume of water that enters the Bay is given approximately by the product of its surface

(entries from the breakwater, and the amplitude of the tide).

In the disposal site dominates the subliminal circulation system and reaches speeds strong

to very strong. In regard to the dumping product of dredging in the designated dumping

areas, is located 9 Km away from the coast and has a depth of 25 m, it also has a volume

of 67,500.000 m<sup>3</sup>, which provides for the early dispersal of the material and erosion of

the promontories.

During this stage, the alterations to the hydrodynamics are timely and temporary, it is of

paramount importance not significantly, and the CAI acquires a value of -2.5. The

occurrence of adverse effects on the environmental elements is likely to impact of low

environmental importance, in a local extension and can be reversible and of low intensity.

SERMUL disposal Project province of Co

" Environmental Impact Study (Category II): " Dredging and waste disposal Project on Telfers Area, Township of Cristóbal, district and province of Colón"

Panama City, Republic of Panama, January 2014

**Operation Phase.** 

At this stage the dredging volumes are lower, there is no deepening greater than that

given in the construction phase; the disturbance to the transverse and longitudinal profiles

are lower than the construction; therefore, they are ad hoc and temporary effects of short-

term, the importance not significant with a value CAI= 0.0, the risk is unlikely, extension

is local.

Below is the general matrix with all sources of impact that the project, which were

identified by each impact on the arrays of rating of Impacts.

**Marine and Coastal Resources** 

Increase in the sedimentation of the Fund

A. Changes in the quality of the sea water in the area of dredging and disposal site

material.

**Construction phase** 

The effects on the quality of the sea water would be mainly related to the re suspension of

particles caused by the dredging that creates an increase in the turbidity and a decrease in

the transparency of the water and for possible leaks of fuel and lubricants from the

dredges and barges that will be operating. At the site of dredging occurs a similar

phenomenon, since the extracted material is deposited in the fund and depending on the

size of the particles, so it will be the degree of impact on the quality of the water. The

degree of involvement in the water quality is related to the transport of particles and the

dynamics of the area, expressed in oceanographic conditions of the sites surveyed. CAI=

-12

**Operation Phase.** 

Avenida Ricardo J. Alfaro, Century Tower Building, Floor 2, Office 201 Tel: (507) 395-4335; Fax: (507) 395-4336; Cel.: 6540-2344 E-Mail: sermulsa @cableonda.net

**SERMUL MANAGEMENT, S.A.** 

Environmental Impact Study (Category II): " Dredging and waste disposal Project on Telfers Area, Township of Cristóbal, district and province of Colón"

Panama City, Republic of Panama, January 2014

During the operation stage, water quality is affected by periodic dredging for the maintenance of the channels or docks. In this case, the alterations are more that all temporary staff in both locations: site of dredging and disposal of dredged material. CAI= -1.8

Negative effects on benthic organisms.

**Construction phase** 

The dredging of the seabed involves the removal of the marine organisms present, especially those who have little or no mobility. These organisms are transported together with sediments dredged to a disposal site. Although the material disposal site there is a removal of the same, the contribution of new sediment directly affects benthic species

present. CAI= -18

**Operation Phase.** 

During the operation stage, the benthic organisms will only be affected by periodic dredging to perform maintenance. These dredge works, although on a smaller scale, repeated the violation that occurred during the construction phase. This situation occurs in the same way in the disposal site material, however, its effects are many children given

the frequency in which to carry out dredging. CAI= -7

C. Alteration of the benthic habitat in the area of dredging and disposal site

material.

**Construction phase** 

The dredging is the removal of the benthic habitat process which is different to the elimination of the agencies. When you delete the marine sediment, creating new conditions and are likely to be other species that take advantage of these new conditions.

The affectation of the benthic habitat is total during the dredging. In the disposal site for

Page 115

Avenida Ricardo J. Alfaro, Century Tower Building, Floor 2, Office 201 Tel: (507) 395-4335; Fax: (507) 395-4336; Cel.: 6540-2344 E-Mail: sermulsa @cableonda.net



Panama City, Republic of Panama, January 2014

dredged material the benthos receives new material which changes the existing conditions, especially if the new material received still are living organisms. CAI= -20

**Operation Phase.** 

During the operation stage of the spring, it is expected that there will be changes in the conditions in which the marine benthos, except that temporarily cause the propellers of boats in relatively shallow areas at the time of berthing. However, these effects on the benthos should be minimal and temporary. The same is true with the periodic maintenance of the canals and docks. CAI= 92.633

D. Affectation of pelagic organisms

**Construction phase** 

During the stage of dredging the pelagic marine organisms can be affected because they have to move away from areas that tend to use normally. In general, these species are moving away from high traffic areas or lots of activity, looking for quieter areas. This

applies in the area of dredging and the disposal site for dredged material. CAI= -77.883

**Operation Phase.** 

During the operation does not expect major changes or effects on pelagic organisms, as these are often subject to maintenance activities and for relatively short periods. CAI= -

1.6

Panama City, Republic of Panama , January 2014

27 9.2-3: Potential Sources of IMPACT CONSTRUCTION PHASE

CONSTRUCTION WORKS  Removal of the material of the seafloor  Dredging of the navigation channel and maneuver The disposal at sea of dredged material Employment Generation X Risk of accidents X X X	2/ 9.2-3: Potential Sources of IMPA	CI CONSINUCII			
Removal of the material of the seafloor  Dredging of the navigation channel and maneuver  The disposal at sea of dredged material  Employment Generation  Removal of the material of the seafloor  X  X  Employment Generation			ACTIONS		
Dredging of the navigation channel and maneuver X  The disposal at sea of dredged material X  Employment Generation X	CONSTRUCTION WORKS	material of the	dumping at		
Employment Generation X	Dredging of the navigation channel and maneuver	X			
	The disposal at sea of dredged material		X		_
Risk of accidents X X	Employment Generation	X		_	
	Risk of accidents	X	X		

Source: Prepared by the consultant, 2013.



Panama City, Republic of Panama , January 2014

28 9.2-4: Potential Sources of Impact Stage of Operation

20 <b>3.2-4.</b> I otential Sources of	Impact Stage of Operation			
		ACTIONS		
WORKS OF OPERATION	Removal of the material of the seafloor			
Periodic maintenance of the navigation channel.	X			
The disposal at sea of dredged material		X		
Maintenance of the measurements necessary for the navigation and maneuver	X	X		
Employment Generation	X			
Risk of accidents	X	X		_

Source: Preparation of the 2013 Consultant.

# Identification and description of potential environmental impacts

From the analysis of the nature and magnitude of the actions of the project, identifies the impacts that could be developed during construction and operation.

Below are the impacts recognized, according to environmental component affected:

29 .299 Table 2-5: Identification and description of potential environmental impacts

Panama City, Republic of Panama , January 2014

Environmental component	Code	Potential Impact	Description	
Oceanography	OC-1	Resuspension of sediments and turbidity	During the dredging and discharge of dredged material bottom sediments are mechanically removed and suspended in the water column. Heavier sediments quickly settle, but the fine sediments, clays and silts remain in suspension and these are transported by the currents and swells covering large areas and generating turbidity, and increasing the concentration of suspended solids, surpassing the natural condition.	
	OC-2	Changes to the bathymetry of the area dredged and download zone	The alterations of the seafloor topography causes an increase of the depths of the channels generating changes in the cross-sectional, longitudinal profiles and formation of dunes or promontories can modify the flow pattern of the affected area.	
	OC-3	Alteration in the hydrodynamics	This impact occurs with increasing depth and formations of channels and training of Promontories	
Marine and Coastal Resources	Marine and Coastal Resources  RMC-1  RMC-2  Changes in the quality of the sea water in the area of dredging and disposal site material  Damage to the bodies of the fund		During the process of dredging occurs are suspension of particles that negatively affect the quality of the sea water, increasing the turbidity and consequently to benthic and pelagic species. At the site of dredging, the contribution of new material also creates a temporary increase in turbidity, altering the quality of the water in the area.	
			The dredging removes the agencies associated with the Fund, especially to benthic species of little displacement. At the site of the disposal of dredged material occurs a peculiar situation as the new material to be incorporated into the substrate and "fall" on the bodies of the area may directly affect species, especially the sessile.	

Panama City, Republic of Panama , January 2014

Environmental component	Code	Potential Impact	Description
	RMC-3	Alteration of the benthic habitat in the area of dredging and disposal site material	In the area of dredging the material or the bottom sediment will be removed, completely eliminating the existing habitats, carrying a habitat alteration, regardless of the animals who are residents of the same. In the disposal site of the material, the habitat is covered by new sediments, which directly affects the morphology of the benthos, depending on the volume of downloaded material.
	RMC-4	Affectation to pelagic organisms	The anthropogenic activities affect to a greater or lesser degree pelagic organisms. During the dredging these tend to move to areas of lots of activity, while at the site of the disposal of material can be affected by the mechanical action of particulates which alter their environment.
Socio-economic	SE-1	Employment Generation	Will consist in the working places that can generate the activity of dredging and disposal.
	SE-2	Risk of accidents	Would consist in the possibility of a worker suffering a certain damage resulting from their work activity. Are considered diseases, diseases or injuries with reason or on the occasion of the work.

Source: Prepared by the consultant. 2013.

Panama City, Republic of Panama, January 2014

### **Assessment of Potential Environmental Impacts**

With the objective of valuing and rank the environmental impacts identified, these are characterized considering quantitative parameters, set out in relative scales. These are combined in an index of Environmental Impact Rating (ISC), which allows for a comparative analysis of the potential alterations of the Project, assigning levels of importance to each of them. The evaluation will consider the potential sources of impact (works and actions of the project), its location, the potentially affected elements of each environmental component and the environmental protection measures contained in the draft.

The rating is performed by environmental component, characterizing the impacts that could potentially affect each of the elements identified in the area of influence.

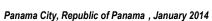
# **Impacts on the Physical Environment**

The impacts take place in two stages: construction and operation. Are of minor importance moderate negative and non-significant importance.

The qualifications of the negative impacts range between -2.5 and -18.0 and are distributed mostly in the construction phase. In the operation stage, fluctuating between 0.0 and 14.0. Table 9.2-6 summarizes the scores obtained for the physical environment.

Table 30 9.2-6 Physical Environment: 30 Rating of environmental impacts according to Item Affected

Code	Potential Impact	Affected element	Environmental Impact Ratin (CAI)	
			Construction	Operation
OC-1	Resuspension of sediments and turbidity	The seafloor and water quality	13 May	-10.5
OC-2	Changes to the bathymetry of the area dredged and download zone	The seafloor	-18.0	-14.0
OC-3	Alteration in the hydrodynamics	Currents	-2.5	0.0
RMC-1	Changes in the quality of the sea water in the area of dredging and disposal site material	The seafloor and water quality	-12.0	-1.8



Source: Prepared by the consultant. 2013.

MANAGEMENT, S.A.

**SERMUL** 

# **Impacts on the Biological Environment**

In the Biological Environment, the impacts also take place during both phases: construction and operation. Negative importance are not significant and moderate negative significance.

The qualifications of the negative impacts fluctuate between -77.883 and -20.0 and are distributed in the construction phase. In the operation stage, fluctuate between -1.6 and 7.0. Table 9.2-7 summarizes the scores obtained for the biological environment.

Table 31 9.2-7 Biological Environment: 31 Rating of environmental impacts according to Item Affected

Code	Potential Impact	Affected element	Environmental Impact Rati (CAI)		
			Construction	Operation	
RMC-2	Damage to the bodies of the fund	Marine Fauna (bottom)	-18.0	7.0	
RMC-3	Alteration of the benthic habitat in the area of dredging and disposal site material	Marine Fauna (benthos)	-20.0	92.633	
RMC-4	Affectation to pelagic organisms	Marine Fauna (pelagic organisms)	-77.883	-1.6	

Source: Prepared by the consultant. 2013

# Impacts on the socio-economic environment

On this medium, there are basically two: one positive impacts in terms of the generation of jobs with ranges in construction of 36.0 and 27.0. The other is negative, and the risk of accidents with ranges in the construction of -10.5 and -12.0 in the operation. Table 9.2-8 summarizes the scores obtained for the socio-economic environment.

Code Potential Impact Affected element Environmental Impact Ra (CAI)
--



Panama City, Republic of Panama, January 2014

Code	Potential Impact	Affected element	Environmental (CA	1 0
			Construction	Operation
SE-1	Generation of jobs	Population	36.0	27.0
SE-2	Risk of accidents	Workers	-10.5	-12.0

Source: Prepared by the consultant. 2013

# **Ranking of Impacts**

# **Positive impacts**

The component that would be altered positively is the socio-economic (population). Below:

33 9.2-9: Impacts of positive significance

Code	Potential Impact		Hierarchy			
SE-1	Generation of jobs		Positive significance			
Source: Pr	repared by the consultant. December 2013					
Note:	Construction phase Operation Phase.					

**Negative Impacts** 

The negative impacts of the project, are hierarchical considering five categories of importance: very high, high, moderate, minor and not significant. With regard to the latter, resulted in a number of **negative impacts with rating importance not significant**, **negative importance of minor**, **moderate negative and importance**.

With **moderate negative importance** are affected the marine environment, marine wildlife Fund (Fund), and marine fauna (benthos); the following tables show in detail these impacts.

34 9.2-10: the Negative Impacts of moderate importance

Code	Potential Impact	Hierarchy	
OC-2	Changes to the bathymetry of the area dredged and download zone	-18.0	Moderate negative significance
RMC-2	Damage to the bodies of the fund	-18.0	Moderate negative significance



Panama City, Republic of Panama , January 2014

Code	Potential Impact		Hierarchy			
KIVIL - 1	Alteration of the benthic habitat in the area of dredging and disposal site material	-20.0	Moderate negative significance			
Source: Pr	epared by the consultant. December 2013					
Note:	Construction phase Operation Phase.					
Source: Property Note:	1: the Negative Impacts of Minor Importance repared by the consultant. December 2013  Construction phase Operation Phase.					
36 <b>9.2-1</b>	16 9.2-12: the Negative Impacts of importance not significant					
Code	Potential Impact		Hierarchy			
	·					

Code	Potential Impact		Hierarchy
OC-1	resuspension of sediments and an increase in the turbidity of		less importance
RMC 13 May- 1	Changes in the quality of the sea water in the area of dredging and disposal site material		Minor -12.0
OC-1	resuspension of sediments and increased turbidity	-10.5	Minor
OC-2	Changes in the bathymetry of the area dredged and download zone		Minor
RMC-2 -14.0	affectation to the bodies of the Fund	7.0	Minor
-2	Risk of		minor accidents -10.5
2	Disk of		minor aggidants 120
OC-3	Alteration in the hydrodynamics	-2.5	A non-significant importance
RMC-4	Affectation to pelagic organisms	- 77.883	A non-significant importance
RMC-1	Changes in the quality of the sea water in the area of dredging and disposal site material	-1.8	A non-significant importance
RMC-3	Alteration of the benthic habitat in the area of dredging and disposal site material	92.633	A non-significant importance
RMC-4	Affectation to pelagic organisms	-1.6	A non-significant importance

Source: Prepared	by the consultant.	December 2013
Source. Frepareu	by the consultant.	December 2013

Note: Construction phase Operation Phase.

9.3. Methodologies used in function of: (a) the nature of the action undertaken, (b) the environmental variables affected; and (c) the environmental characteristics of the area of influence involved.

ovince of Colon"

Panama City, Republic of Panama , January 2014

The methodology consists of a set of procedures that will be used to identify and assess the potential environmental impacts generated by the project, so that it is possible to

design measures to reduce negative impacts and enhance positive impacts.

This set of procedures follows a sequence of methodological steps which includes the

identification of all the impacts that could be generated on the environmental elements in

the areas of influence of the project.

**SERMUL** 

**MANAGEMENT, S.A.** 

The identification and assessment of impacts is developed through the comparative

analysis of the current status of the elements of the components of the environment that

have been described, characterized and analyzed with the potential alterations that will be

presented on the attributes of those elements during the execution of the project, which is

listed in the description of the project.

The range of the prediction and assessment of impacts is referred to the construction and

operation phases of the project. The exclusion of the stages of data collection and

abandonment is based on the following considerations:

• The stage of acquisition of information for the different components of the

project, includes activities that correspond mainly to curriculum design, without

involving actions on the environment.

• The project does not provide a closure or abandonment of their operations.

The methodological steps followed for the identification, prediction, analysis, assessment

and organization of impacts are the following:

Identification of potential sources of impact

Identification and description of potential impacts and affected components, and

Rating and Ranking of impacts.

**Methodological Steps** 

Avenida Ricardo J. Alfaro, Century Tower Building, Floor 2, Office 201 Tel: (507) 395-4335; Fax: (507) 395-4336; Cel.: 6540-2344

E-Mail: sermulsa @cableonda.net

SERMUL MANAGEMENT, S.A.

Panama City, Republic of Panama, January 2014

**Identification of potential sources of Impact** 

From the description of the project and the analysis, we identify, for each of the

components of the project, the works and actions that can potentially generate some

degree of environmental alteration. These actions, which constitute potential sources of

impact, are common to several of the project works.

The definition of the works and their actions is presented in section C Description of

Project.

Identification and description of the type of Potential Impacts

On the basis of the analysis of the works and actions of the project, its area of occurrence

and the general characteristics, identifies the potential environmental impacts that may

result from the construction and operation of the project.

The potential impacts are presented in a table that includes the environmental component

affected, a code identifier, the name of the impact and its description.

**Qualification Process Impacts** 

The process of qualifying impacts is developed from the analysis of the following

aspects:

• The characteristics and activities of the project,

• The elements identified in the area of influence of each environmental component,

• The potential sources of impact (actions associated with project activities) in each

sector identified,

Environmental protection measures referred to by the project itself.

The environmental rating of impacts (ISC) is a tool that facilitates the ranking of impacts,

in order to prioritize and plan the implementation of mitigation measures, compensation

Avenida Ricardo J. Alfaro, Century Tower Building, Floor 2, Office 201 Tel: (507) 395-4335; Fax: (507) 395-4336; Cel.: 6540-2344 E-Mail: sermulsa @cableonda.net



Panama City, Republic of Panama, January 2014

or restoration. The CAI is organized by environmental component, evaluating the impacts that could potentially affect each of the elements identified in the area of influence.

The CAI of an impact is determined on the basis of the allocation of quantitative parameters, set out in relative scales, to each of the environmental impacts.

The final assessment is obtained from an index that reflects multiple quantitative and qualitative characteristics of the impact.

The parameters that are defined are those identified by the environmental regulations in force, the weighted average for the CAI in the following way:

### $CAI = Ca \times RO \times (GP + E + Du + Re) \times IA$

Where:

Ca Character

RO Risk of Occurrence

GP DEGREE OF DISTURBANCE

And Extension

Du Duration

Re Reversibility

IA Environmental Importance

The Environmental Impact Rating (ISC) is the numeric expression for each environmental impact, resulting from the interaction or combined action of factors that define the probability of occurrence of the impact, the extent to which could manifest itself (degree of disturbance, extension, duration and ability to be reversed) and the environmental value or importance of the element that is altered or impacted.

Panama City, Republic of Panama , January 2014

The importance of the Environmental Impact Rating is classified according to a scale of conceptual hierarchy, which is presented below:

 Table
 9.3-1: Ranking of 37 Impacts

Table		anking of 37 Impacts		
	ge of AI	Hierarchy		
0	+36	Positive significance	The effects of the impact impact positively on the environmental elements of intervention by the Project	
0	-5.3	A non-significant importance	The occurrence of adverse effects on the environmental elements is likely to affect a resource of low environmental importance, in an average length or local, in a period of short duration. The effects are generally reversible and of low intensity.	
-5.4	-14.3	Minor	The occurrence of negative or positive effects on the environmental elements is likely or certain, affect a resource of low environmental importance, in an average length or local. The effects are generally reversible and average duration and low intensity.	
-14.4	7.217	Moderate importance	The occurrence of negative or positive effects on the environmental elements is certain, affect a resource of medium to high environmental importance, in an average length or local. The effects are generally reversible, duration, and intensity.	
-21.7	25.41 7	High Importance	The occurrence of negative or positive effects on the environmental elements is certain, affect a resource of medium to high environmental importance, in a wide range. The effects are generally reversible, permanent and important intensity duration.	
-30.7	-36.0	Very high importance	The occurrence of negative or positive effects on the environmental elements is certain, affect a resource of high to very high environmental importance, in a wide range. The effects are generally irreversible, permanent duration and intensity.	

> Page 129

SERMUL MANAGEMENT, S.A.

Panama City, Republic of Panama, January 2014

9.4. Analysis of the social and economic impacts to the community produced by the project

The majority of the positive impacts of the project, product of the economic and social

impact, practically all would capitalize with the operation of the project, which is

transformed into an inducer of jobs and activities. Similarly, construction activities also

act as generators of employment, which in turn contributes to the improvement of the

quality of life.

For the operation of the project, the qualification of the positive impacts is 36.0, while the

negative impacts of moderate importance vary with scores of 0.0 to -20.

On the negative, of greater weight affect the benthic habitat temporarily by the activity of

dredging and disposal of material.

**Positive impacts** 

The components that would be altered positively are socio-economic (Population).

10. Environmental Management Plan (EMP)

The present Environmental Management Plan (EMP) has been prepared taking as a

reference the information obtained in the work of the technical team, the identification

and assessment of environmental impacts and the measures suggested by the team for the

environmental impacts identified, which allows you to run the WFP on the same criteria.

**General Objective:** 

Provide a simple document that addresses the most important aspects to activate the

response to problems that arise in the operations of the dredging.

Avenida Ricardo J. Alfaro, Century Tower Building, Floor 2, Office 201 Tel: (507) 395-4335; Fax: (507) 395-4336; Cel.: 6540-2344

E-Mail: sermulsa @cableonda.net



Panama City, Republic of Panama, January 2014

10.1. Description of mitigation measures specific to each environmental impact.

The objective of the program is the execution and implementation of the necessary measures to prevent and minimize the negative impacts that could produce the dredging activities of the seabed is considered the most important source of alteration to the physical chemical parameters that regulate the quality of the water. In addition to these

activities fuel leakage can occur or hydrocarbons from boats or equipment.

Measures for the Control to the alteration of the quality of the marine water

The impact on the quality of the waters occurs mainly during the dredging activities navigation channel area of maneuver, in addition to the disposal of dredged material. Then it is proposed the implementation of the following measures during the construction

phase and operation:

To optimize the speed of sucking and pumping of dredged material

Establish a program of permanent control of the use and maintenance of the

equipment to be used in the dredging, so that there is no leakage or loss of fuel or

lubricants. The maintenance program for the team must ensure the operation of

the equipment in an efficient manner and without any leaks.

Fuels and lubricants must be disposed of in suitable containers. In addition, the

greasing, supply and transfer of fuels and lubricants in open sea shall be carried

out by trained personnel to meet the standards of environmental quality for

waters. Collect and recycle the lubricants and greases during and after the actions

of maintenance dredging equipment, complying with the Law 6 of 2007.

All wastes that are generated during the dredging, must be collected, deposited in

punches and transported to the landfill.

Do not discharge ballast water, waste or throw solid waste to the sea.

Panama City, Republic of Panama, January 2014

- To implement the norms and conventions (MARPOL 73-78) to reduce marine pollution by oil spills
- Train staff on issues related to spills and accidents with substances such as fuel or lubricants;
- Dispose of absorbent oil and floating barriers to avoid short-term the dispersion of hydrocarbons in the water.
- Apply the technical requirements for the implementation of dredging works in accordance with the Panama Maritime Authority (AMP);
- Comply with what is established in the 35-2000 DGNTI-COPANIT Standard on Water, Liquid Effluent Discharge directly to bodies and bodies of surface water and groundwater, continental and maritime.
- Implement the plan for monitoring the quality of the marine water and sediment.
- Implement measures of monitoring, surveillance and control such as visual inspections and periodic monitoring of the water quality of both at the stage of construction and operation.

Page 131

# Measures to control the spillage of Dredged Material During Transport

- Mark a safe path for the transport of dredged material to the disposal site material.
- Do not overfill the transport equipment of dredged material;
   Inspect and give frequent maintenance to the system of floodgates of drain,
   To ensure its proper functioning;
- View from the deck of the barge, the possible loss of dredged material by overflow from the tub of containment during the transfer of the same;
- To ensure, through the use of a GPS, that sediments are deposited within the designated as final disposal site and not outside of it;
- Check that the Out of disposal sites, after depositing the material, the floodgates are properly closed



Panama City, Republic of Panama, January 2014

 Carry out a bathymetry of the dredging area and the final disposal site once the dredging activity;

 Comply with what is established in the 35-2000 DGNTI-COPANIT Standard on Water, Liquid Effluent Discharge directly to bodies and bodies of surface water and groundwater, continental and maritime and

• Implement measures of monitoring, surveillance and control such as visual inspections and periodic monitoring of the quality of the water.

Measures for the Control of the Dispersion of particles of sediment (Site of dredging and disposal site)

Although it is very difficult to establish a mitigation measure are listed some recommendations.

• Efficient use of a low invasive dredging equipment. You must use a hydraulic dredger. The suction dredge for drag, is Split type (opening to the east) or with Gates of Fund is the most appropriate alternative for the dredging.

• Use the Protocol available through default m 200 cells and determine the initial point of discharge, by in situ verification, as well as its dispersion.

• Characterize the oceanographic and physicochemical conditions during a weekly spill and establish control points in nearby areas. Turbidity plume modeling.

• Ensure that the disposal of dredged material is carried out in accordance with the quadrants established within the disposal sites, checking the position of the coordinates of each quadrant through the use of a GPS.

 Ongoing coordination of the activities of dredging and disposal, to prevent the discharge of dredged materials fine during the occurrence of adverse weather conditions.

• Implement the measures for the control of the deterioration of the quality of sea water, corresponding to the turbidity and



Panama City, Republic of Panama , January 2014

 Implementation of the Plan of monitoring of the quality of marine water and sediment.

The mitigation measures during the construction phase can be found in the table below:

10.1-1: Mitigation Measures, construction phase

10.1-1. Whigation Weastres, Construction phase					
Environmental component	Code	Potential Impact	Measures of Mitigation	Measures of compensation	Cost of the measure (B/.)
Oceanography	OC-1	Resuspension of sediments and turbidity	Ongoing coordination of the activities of dredging and disposal, to prevent the discharge of dredged materials fine during the occurrence of adverse weather conditions.	Not required	5,000.00
	Oceanography OC-1 of sediments		Do not overfill the transport equipment of dredged material; Inspect and give frequent maintenance to the system of floodgates to drain, to ensure their proper functioning; View from the deck of the barge, the possible loss of dredged material by overflow from the tub of containment during the transfer of the same; To ensure, through the use of a GPS, that sediments are deposited within the designated as final disposal site and not outside of it; Check that the Out of disposal sites, after depositing the material, the floodgates are properly closed.	Not required	5,000.00

Panama City, Republic of Panama , January 2014

Environmental component	Code	Potential Impact	Measures of Mitigation	Measures of compensation	Cost of the measure (B/.)
	OC-3	Alteration in the hydrodynamics	Do not discharge ballast water, waste or throw solid waste to the sea.  To implement the norms and conventions (MARPOL 73-78) to reduce marine pollution by oil spills.  Train staff on issues related to spills and accidents with substances such as fuel or lubricants.  Dispose of absorbent oil and floating barriers to avoid short-term the dispersion of hydrocarbons in the water.  Apply the technical requirements established by the Panama Maritime Authority (AMP).  Comply with what is established in the dgnti-COPANIT Standard 35-2000  Implement the plan for monitoring the quality of the marine water and sediment.	Not required	5,000.00
Marine and Coastal Resources	Coastal RMC-1 area of		Implement the measures for the control of the deterioration of the quality of sea water, corresponding to the turbidity.  Implementation of the Plan of monitoring of the quality of marine water and sediment.	Not required	7,000.00
	RMC-2	Damage to the bodies of the fund	Implement measures of monitoring, surveillance and control such as visual inspections and periodic monitoring of the quality of the water.	Not required	7,000.00
	RMC-3	Alteration of the benthic habitat in the area of dredging and disposal site material	To optimize the speed of suction and pumping of dredged materials.  Establish a program of permanent control of the use and maintenance of the equipment to be used in the dredging, so that there is no leakage or loss of fuel or lubricants. The maintenance program for the team must ensure the operation of the equipment in an efficient manner and without any leaks.	Not required	7,000.00



Panama City, Republic of Panama , January 2014

Environmental component	Code	Potential Impact	Measures of Mitigation	Measures of compensation	Cost of the measure (B/.)
	RMC-4	Affectation to pelagic organisms	Comply with what is established in the 35-2000 DGNTI-COPANIT Standard on Water, Liquid Effluent Discharge directly to bodies and bodies of surface water and groundwater, continental and maritime.  Dispose of absorbent oil and floating barriers to avoid short-term the dispersion of hydrocarbons in the water  Do not discharge ballast water, waste or throw solid waste to the sea.	Not required	5,000.00
Socio-economic	SE-1	Employment Generation	Positive	Not required	S/E
	SE-2	Risk of accidents	Set the program of first aid and safety measures for workers	Not required	S/E

S/E: without setting the amounts, which will depend on the agreements with contractors as soldaria responsibility of both parties. Source: 2013 SERMUL CONSULTANTS, S.A.

10.1-2: Operation Stage of the Mitigation Measures

Environmental component	Code	Potential Impact	Measures of Mitigation	Measures of compensation	Cost of the measure (B/.)
Oceanography	OC-1	Resuspension of sediments and turbidity	Ongoing coordination of the activities of dredging and disposal, to prevent the discharge of dredged materials fine during the occurrence of adverse weather conditions.	Not required	5,000.00



Panama City, Republic of Panama , January 2014

Environmental component	Code	Potential Impact	Measures of Mitigation	Measures of compensation	Cost of the measure (B/.)
	OC-2	Changes to the bathymetry of the area dredged and download zone	Do not overfill the transport equipment of dredged material; Inspect and give frequent maintenance to the system of floodgates to drain, to ensure their proper functioning; View from the deck of the barge, the possible loss of dredged material by overflow from the tub of containment during the transfer of the same; To ensure, through the use of a GPS, that sediments are deposited within the designated as final disposal site and not outside of it; Check that the Out of disposal sites, after depositing the material, the floodgates are properly closed.	Not required	5,000.00
	OC-3 Alteration in the hydrodynamics		Do not discharge ballast water, waste or throw solid waste to the sea.  To implement the norms and conventions (MARPOL 73-78) to reduce marine pollution by oil spills.  Train staff on issues related to spills and accidents with substances such as fuel or lubricants.  Dispose of absorbent oil and floating barriers to avoid short-term the dispersion of hydrocarbons in the water.  Apply the technical requirements established by the Panama Maritime Authority (AMP).  Comply with what is established in the dgnti-COPANIT Standard 35-2000  Implement the plan for monitoring the quality of the		5,000.00

Panama City, Republic of Panama , January 2014

Environmental component	Code	Potential Impact	Measures of Mitigation	Measures of compensation	Cost of the measure (B/.)
Marine and Coastal Resources	RMC-1	Changes in the quality of the sea water in the area of dredging and disposal site material	Implement the measures for the control of the deterioration of the quality of sea water, corresponding to the turbidity. Implementation of the Plan of monitoring of the quality of marine water and sediment.	Not required	7,000.00
	RMC-2	Damage to the bodies of the fund	Implement measures of monitoring, surveillance and control such as visual inspections and periodic monitoring of the quality of the water.	Not required	7,000.00
	RMC-3	Alteration of the benthic habitat in the area of dredging and disposal site material	To optimize the speed of suction and pumping of dredged materials.  Establish a program of permanent control of the use and maintenance of the equipment to be used in the dredging, so that there is no leakage or loss of fuel or lubricants. The maintenance program for the team must ensure the operation of the equipment in an efficient manner and without any leaks.	Not required	7,000.00
PMC-A		Affectation to pelagic organisms	Comply with what is established in the 35-2000 DGNTI-COPANIT Standard on Water, Liquid Effluent Discharge directly to bodies and bodies of surface water and groundwater, continental and maritime.  Dispose of absorbent oil and floating barriers to avoid short-term the dispersion of hydrocarbons in the water  Do not discharge ballast water, waste or throw solid waste to the sea.	Not required	5,000.00
Socio-economic	SE-1	Employment Generation	Positive	Not required	S/E



Panama City, Republic of Panama, January 2014

Environmental component	Code	Potential Impact	Measures of Mitigation	Measures of compensation	Cost of the measure (B/.)
	SE-2	Risk of accidents	Set the program of first aid and safety measures for workers	Not required	S/E

S/E: without setting the amounts, which will depend on the agreements with contractors as a liability of both parties. Source: 20132013 SERMUL Consultants, S.A.

The construction of the project, includes the set of investments and activities that the Company undertakes to perform under the technical parameters, economic and environmental objectives laid down in the law, so that they could start the operation of the project.

The objectives to be achieved with the preparation of the WFP are:

- Check early and in a timely manner, the implications that construction activities, may have on the biophysical and socio-economic and cultural aspects of the site involved.
- Identify and establish the different components of the WFP to be included in the project.

### **Program for the Protection of the Marine Sediment**

#### Measures for the control of changes in the topography of the Seabed

The alteration in the topography of the seabed is an inevitable occurrence of impact during the construction phase, which will take place both at the site of dredging and in the final disposal site, so that the measures that are proposed for the same rather aim to reduce, as far as possible, the affectation of this medium. Considering the above, it is proposed that the implementation of the following measures:

• The bathymetric both at the site of dredging and the disposal site.

SERMUL
MANAGEMENT, S.A.
SERVICIOS MÚLTIPLES

Panama City, Republic of Panama, January 2014

• Conduct a study to identify the equilibrium bathymetric profiles, the slopes and heights appropriate to the disposal site, taking into account local conditions and

their effect on the stability of the deposited material;

• Ensure that the disposal of dredged material is carried out in accordance with the

quadrants established within the disposal site, checking the position of the

coordinates of each quadrant through the use of a GPS.

It is recommended that, during the operation phase, implement, for the disposal site, the

same measures outlined above for the construction phase.

Measures for the Control to the affectation of the marine sediment

The disturbance to the marine sediment is an unavoidable situation during dredging and

disposal of dredged material. However, once these activities have ceased, the ecosystem

may return in the medium term, to its original natural conditions. However, to alleviate to

some extent the damages produced, it is recommended that the implementation of the

remedial measures, including for the control to the alteration of the quality of the marine

water and sediment particle dispersion.

Listed below are the programs that make up the WFP:

• Prevention and Mitigation of Environmental Effects, on the basis of the

criterion that it is always better to prevent and minimize the occurrence of

environmental and social impacts, which mitigate them or correct them, have

worked a group of practical guidelines. Therefore: To prevent a balboa, mitigate

10 balboas and correct 100 balboas. As it is obvious that the idea is really prevent.

• Contingencies intended to provide a quick and effective response to the possible

presence of emergent events.

• Occupational Health and Safety, to determine the minimum quality standards

required, which must be observed in the aspects related to: personal protective

Avenida Ricardo J. Alfaro, Century Tower Building, Floor 2, Office 201 Tel: (507) 395-4335; Fax: (507) 395-4336; Cel.: 6540-2344 E-Mail: sermulsa @cableonda.net

SERMUL MANAGEMENT, S.A. " Environmental Impact Study (Category II): " Dredging and waste disposal Project on Telfers Area, Township of Cristóbal, district and province of Colón"

Panama City, Republic of Panama, January 2014

equipment; reports of accidents and injuries; transport of personnel, equipment and materials; emergency equipment and hygiene and first aid.

- Environmental training, through the identification of the minimum content required for employees to carry out specific construction tasks in a way that is compatible with the environment.
- Community Relations, whose basic components have been structured according to the following criteria:
  - In order, if possible, the participation of unskilled labor in the project,
- **Monitoring**, focused on obtaining analytical information for:
  - Check the implementation of the mitigation measures and the characteristics and efficiency of the same,
  - Track linked to the restoration of the areas audited and/or affected.

## 10.2. Responsible for the implementation of the measures.

r and oject, Page 140

The entity responsible for the implementation of the measures will be the promoter and the contractor because in the employment contract with the promoter of the project, include clauses related to such compliance.

#### 10.3 Monitoring

During the execution of the project must undergo a series of environmental monitoring, with the objective to ensure that operations do not affect, in a meaningful way, to the environment, namely:

#### **Environmental audits**

In accordance with the applicable environmental regulations will be the tool to evaluate the implementation and effectiveness of the Environmental Management Plan, check the conformity with the applicable environmental regulations, and propose relevant recommendations, during the phases of construction, operation, maintenance.



Panama City, Republic of Panama, January 2014

The institutions involved in the audit are: National Environmental Authority (ANAM), Aquatic Resources Authority of Panama (ARAP), Ministry of Health (MINSA), Ministry of Housing and Land (MIVIOT), Administrative Unit of goods reversed (UABR) of the Ministry of Economy and Finance, Municipal Authorities, among others.

For the purposes of what is mentioned in the previous paragraph, the promoters of the project must designate a person, which will be responsible for carrying out the coordination with the above-mentioned institutions and environmental follow-up to the different actions during each of the stages of the project (in the first instance is delegated the responsibility to the project promoter). The designated as responsible for the monitoring, must assume the following activities:

- Ensure compliance with the appropriate environmental measures at the start of each stage.
- To comply, the schedule of monitoring to follow in order to comply with the rules and mitigation measures.
- Adequate monitoring of progress in each of the stages, ensuring compliance with the environmental measures for monitoring and mitigation.
- Reporting of monitoring activities and progress of the project's environmental regulatory institutions when requested, which must assess these reports.
- Coordinate the inspection visits and periodic evaluation of the progress of the work to verify whether it complies with the environmental requirements raised in this environmental study (WFP).
- In the event of problems inherent in environmental monitoring, you must inform your top to apply corrective measures immediately and prepare a detailed report of the case.
- Must be field forms (checklists) for environmental monitoring of the different stages of the work.



Panama City, Republic of Panama, January 2014

 Check that the corrective measures are met in accordance with the environmental requirements of the project and avoid the potential environmental problems that may arise.

10.3-1: Environmental Monitoring Program.

Plans and Programs	Construction phase	Responsible	Control	Annual cost B/
Evaluation of the impacts generated	Monthly	Company	ANAM	3,000.00
Implementation of Mitigation Measures Efficiency of the mitigation measures implemented, Corrective measures not provided for.	Fortnightly	Company	ANAM	5,000.00
Environmental Management Plan Verification of compliance through a checklist.	Monthly	Company	ANAM	3,000.00
Contingency Plan Report of emergencies and The corrective measures applied	Semi-annual	Company	ANAM	5,000.00
Environmental Education Plan Reports of results,	At the beginning of the project	Company	Company ANAM	2,500.00

10.3-2: Monitoring Plan. First Year

Type of Monitoring	Action	Implementati on Schedule	Legal Criteria	Responsible	Annual Cost B/
Preventive measures of occupational safety and health	Review of compliance practices, preventive measures and hygiene in the workplace	Semi-annual	COPANIT DGNTI 44- 2000, 45- 2000	Company	12,000.00
Documentation	Create a file of all the monitored data	Semi-annual	Business	Company	5,000.00

**Note:** The implementation of mitigation measures, follow-up and monitoring, are set for the first year for the economic aspect, not like this, during the stages and phases of the project, during their implementation.

# **Control Mechanisms**

Panama City, Republic of Panama, January 2014

The Environmental Monitoring Plan, will continue to follow-up mechanisms and monitoring that are detailed below.

For the project proposed by the Promoter, the mechanism of control of Follow-up and Monitoring Plan, it shall be the responsibility of the sectoral authorities, in the exercise of their legal powers, participate in the Environmental Impact Assessment Process, monitor the ongoing compliance with the rules and conditions on the basis of which e s was approved the study submitted to the Company.

The sectoral authorities and public services, for the activity to develop are the following: National Environmental Authority (ANAM) - Regional Administration of Colon, Ministry of Health (MINSA), Ministry of Labor, Ministry of Housing, Administrative Unit of goods reversed (UABR) of the Ministry of Economy and Finance, in the municipality of Colón, among others.

Page 143

### **10.4 Implementation Schedule**

According to what is established in the lease and investment, the implementation of the project will be carried out according to the schedule attached.

10.4-1: Schedule of Implementation

PHASES	DURATION	DESCRIPTION	
I	90 Days	Government permits and authorizations	
I	120 days	Financing Negotiation and conditions	
I	60 Days	Financing Signing of contracts	



Panama City, Republic of Panama, January 2014

II	270 days	Dredging and Disposal of Waste
----	----------	--------------------------------

10.5 Citizen Participation Plan

As stipulated in the Executive Decree No. 123 and No. 155, it is recommended to involve the community in regard to the Environmental Impact Studies, participation through interviews and/or surveys, where the population close to the area to express their opinion in relation to the project, its positive or negative impacts that it can generate the environment and the extent of nuisance to the community.

Within the first phase of the citizen participation plan, was carried out the collection of information in the communities near the project.

We proceeded to:

- 1. Visit the project area
- 2. Tour of the community
- 3. Application of a structured survey
- 4. Data collection and analysis of information.

10.5-1: Citizen Participation Plan

Actors	Resources	Actions	Responsible
Phase 1 -	Economic and social situation	Tour of the community (social and economic)	Developer / Consultant
Community	General opinion on the project	Implementation of surveys (public consultation)	
Phase 2 - Promoter	Material on the project	Disseminate information about the project to the community and to the authorities of the area, through	Developer / Consultant



Panama City, Republic of Panama, January 2014

Actors	Resources	Actions	Responsible	
		meetings and		
		delivery of		
		information material		
		on the project.		
		Notices in the		
		newspaper.		
Phase 3 - Community Promoter Authorities	All Social Actors	Take into account to		
		the community for		
		the work to be		
		performed.	Promoter/ community/ Authorities	
		Promote activities		
		that are directed		
		toward the care and	Aumornies	
		preservation of the		
		natural resources of		
		the area.		

#### 10.6 Risk Prevention Plan

Page 145

For the implementation of this chapter is part of the criterion to avoid and minimize the occurrence of environmental and socio-economic impacts, rather than mitigate them or correct them, however, as the implementation of the project involves the generation of impacts, present a series of preventive and mitigating measures.

Preventive measures are those that are to be incorporated into the project design and/or to be applied prior to the implementation of activities whose impacts are intended to prevent or minimize.

## **Objectives**

- Establish actions to minimize impacts on the environment.
- Propose measures that can prevent and mitigate the impacts.

#### **Activities**

Panama City, Republic of Panama, January 2014

# General measures of prevention and mitigation

 The maximum amplitude of the permanent right-of-way shall not exceed the specifications.

• When you need to run jobs in the vicinity to public facilities that could suffer damage as a result of its operations, it should begin such work to make the necessary arrangements to adequately protect such facilities (e.g. roads and public and private).

• After finishing the construction, all construction debris will be removed from the domain, and that path will be worked to restore it according to what is established in the program of rehabilitation of affected areas.

The staff involved in the activities of construction shall be in accordance with the Training Plan of this document, the appropriate instruction on the basic aspects of industrial safety and environmental management such as waste management, appropriate location of the organic layer of the soil, industrial safety and community relations.

• All the work teams that are working on the line must have a first aid kit (coordinated by a nurse trained in each group), and equipment for control of small liqueos if necessary.

The transportation of equipment shall be carried out using the existing access, considering not cause inconvenience to the inhabitants of the sides of the roads and the possible deterioration of some of them.



Panama City, Republic of Panama, January 2014

Specific measures of prevention and mitigation

The contamination of soils

• To avoid contamination of the soil with the equipment used shall maintain an

appropriate level of maintenance of the equipment.

Will spill clean-up equipment accessible to the areas of operations.

Waste Management Plan (PMD).

It is expected that the Waste Management Program (PMD) to comply properly with the

following legal environmental requirements:

**Objectives** 

The goals and objectives of the Waste Management Plan for this project include:

• Comply with applicable environmental laws and regulations.

• Eliminate, prevent or minimize the environmental impacts associated with the

generation of waste.

• Reduce the costs associated with waste management and the protection of the

environment, instructing and encouraging the employees and workers, to reduce

the generation of waste and to manage them efficiently in accordance with the

alternatives chosen:

Activities

Under the Plan for Waste Management, the relevant authorities will follow up the waste

flows and maintain an inventory of the waste generated by the dredging operations such

as the sludge tank operation in the area of provision.

The waste inventory will be used to quantify the waste predictable and help to focus on

the areas in which they will be able to deploy efforts to minimize the amount of the same.

Avenida Ricardo J. Alfaro, Century Tower Building, Floor 2, Office 201 Tel: (507) 395-4335; Fax: (507) 395-4336; Cel.: 6540-2344 E-Mail: sermulsa @cableonda.net

SERMUL
MANAGEMENT, S.A.
SERVICIOS MÚLTIPLES

" Environmental Impact Study (Category II): " Dredging and waste disposal Project on Telfers Area, Township of Cristóbal, district and province of Colón"

Panama City, Republic of Panama, January 2014

The inventory should put emphasis on the areas that pose the greatest risk to the environment or that have the greatest potential for future risks.

The waste generated as a result of the contractor's activities that are covered in the contract the contractor, will be prepared in accordance with this WFP and other national rules that are applicable.

Classification

All the staff of the contractor shall have direct responsibility for the classification of Waste generated in their activity and each shall maintain appropriate conditions and the use of appropriate containers.

**Waste Management** 

The following describes the basic measures that will be used for temporary storage and disposal of solid and liquid waste:

 A record shall be kept that includes quantities and management method used for all waste

• The waste containers will be coated or constructed of materials that are compatible with the stored waste.

- Roles of household and sanitary source will meet in closed plastic containers to avoid the presence of rodents, flies and other insects, for later disposal at the landfill site identified by the developer along with their contractors, notice or request for permission to the municipality of the province of Colon.
- The plastic containers will be stored in a basket and/or metal or plastic tank, for subsequent recycling; the same can be applied to the case of the remains of wood, before its reuse as stakes or final disposal for recycling in the first case and return to the soil as plant material in the second.
- No hydrocarbon liquid or solid waste containing hydrocarbons, it will be drained or discharged to the environment.

SERMUL MANAGEMENT, S.A.

Panama City, Republic of Panama, January 2014

Waste minimization

Refers to the methods and technologies aimed at reducing or minimizing the amount of

waste at its source of origin and/or the risk posed to humans and the environment.

The adequacy of specific strategies related to certain changes in operations, non-

polluting, the timely maintenance of machinery and equipment and the cost of the

disposal of excess items, are key factors for the correct application of this alternative.

The reduction in sources of waste generated is one of the most widely accepted

alternatives. The activities to be followed will be:

• Waste Land with hydrocarbons; cans; kitchen scraps and junk food, batteries,

paper, hoses, oils, lubricants are among those whose generation can be reduced

by implementing appropriate technical staff training and use for each case.

• With this background, and in order to implement the policy of waste

minimization, you must do the training to staff in accordance with the Training

Plan.

10.7 Rescue Plan and relocation of Fauna and Flora

Does not apply to this project.

10.8 Environmental Education Plan

The Environmental Education Plan includes programs related to the components of the

Environmental Management Plan. This plan is aimed at technicians and field personnel

who will carry out the construction activities, action which will lead to the knowledge

and compliance with company policies and operating procedures established.

Avenida Ricardo J. Alfaro, Century Tower Building, Floor 2, Office 201 Tel: (507) 395-4335; Fax: (507) 395-4336; Cel.: 6540-2344 E-Mail: sermulsa @cableonda.net

SERMUL
MANAGEMENT, S.A.
SERVICIOS MÚLTIPLES

Panama City, Republic of Panama, January 2014

**Objectives** 

Provide the knowledge and necessary training to staff in aspects related to the

management of the safety procedures and the protection of the environment.

• Perform the strict monitoring of the training plan, to ensure that personnel are

familiar and correctly applied environmental measures established within WFP.

The Plan is aimed at all personnel of the company and contractor working on the project.

This plan will be directed in particular to the knowledge of the preventive and mitigating

measures for the construction phase.

**Activities** 

• The Industrial security personnel of the company, will be responsible for meeting

the training needs of staff (and contractors) operating in the different sectors; that

is to say, you should review the implementation of the Program of Training and

should coordinate new dates for the implementation of talks.

It will track the training received by staff this is carried out by means of a record

that contains the information of the talks received. (Attendance Sheet).

The assessment will be conducted weekly of the effectiveness of the training

provided to staff by using the following criteria: analysis of non-conformities and

quasi-accidents; Analysis of environmental incidents and personal accidents; and

analysis of audits and inspections.

• Weekly presentations will be made to the contractor's representative to learn

about the components of the Environmental Management Plan, the

environmental and social impacts of the project together with mitigation and

prevention measures.

Avenida Ricardo J. Alfaro, Century Tower Building, Floor 2, Office 201 Tel: (507) 395-4335; Fax: (507) 395-4336; Cel.: 6540-2344

E-Mail: sermulsa @cableonda.net



Panama City, Republic of Panama, January 2014

- The general themes to be included during the implementation of the Training Plan will be the following:
  - Environmental and social impacts caused by the construction along with mitigation and prevention measures.
  - The Environmental Management Plan of the present study addressed to the staff of the company, contractor company. This program will be according to the functions that each employee plays within the project.
  - Procedures and drills for the Contingency Plan that will include: handling of equipment and material response.
  - Procedures and measures of occupational health and industrial safety (Plan of Industrial Safety and Occupational Health).
  - Procedures for the proper use and handling of personal protective equipment.
  - Procedures for the proper management of waste generated by the construction operations (Waste Management Plan).

10.9 Contingency Plan

The Contingency Plan for this EsIA, is an internal document that is used as a guide, for the implementation of the actions that require emergency cases as a product of the following:

Accidental or unexpected risks

The Contingency Plan part of the development of various scenarios of incidents that might occur during the useful life of the facilities, plans to respond to these events, procedures for implementing these plans or guidelines for action, coordination, materials, equipment use, communication system, etc. is oriented to provide an immediate and effective response to any emergency situation that includes fuel spills or accidents, with the purpose of preventing impacts to human health, protect the community property in the

**SERMUL** MANAGEMENT, S.A.

Environmental Impact Study (Category II): " Dredging and waste disposal Project on Telfers Area, Township of Cristóbal, district and province of Colón"

Panama City, Republic of Panama, January 2014

area of influence and reduce the risks for the environment and the operation of the facilities.

**Objective** 

Provide the basic guidelines for rapid and effective response to any emergency

situation that could be presented during the execution of the project.

**Activities** 

The Contingency Plan is activated upon the occurrence of an incident or accident. The

decrease in the risk of an incident, either in terms of the probability as its magnitude, is

achieved by following the guidelines set out in the Waste Management and Occupational

Health and Safety.

The Contingency Plan is designed to combat damage of different magnitude and will

include the following groups and constituencies of support:

Key Personnel: Personnel that by their specialty and training is prepared to

counter the accident.

Control group: Staff trained to respond to an emergency.

Base of operations: Place where they go.

Center of operation: Where are the instructions for the base of operations.

Medical Assistance Center: adequate equipment and specialized staff for

personal injury.

**Organization of the Contingency Plan** 

For the operation and running a structural box set, that will make maximum use of

existing human resources, while maintaining the levels of authority and delegation, with

the purpose of developing the Plan together.

Avenida Ricardo J. Alfaro, Century Tower Building, Floor 2, Office 201 Tel: (507) 395-4335; Fax: (507) 395-4336; Cel.: 6540-2344



Panama City, Republic of Panama, January 2014

Once the work is a listing that determines the specific roles, the media and calling plans, contacts with governmental and non-governmental organizations, hospitals, etc.

# Procedure in the event of a contingency

The following specific action steps that should be followed in the event of a contingency. This procedure may be modified to incorporate additional information that is relevant.

- Set the location of the event, estimate the size and type of event.
- Carry out specific actions to control it.
- Notify the occurrence according to plan.
- Notify government authorities if necessary.
- Take corrective actions in the short and long term.
- Modify operations to prevent the recurrence potential of the incident.
- Documenting and investigating the incident in a form.

# **Contingency Procedure**

# Staff Training

All the staff that is part of the emergency response team or, should be adequately trained in the operation and maintenance of the equipment. Several sessions will be developed to inform, instruct and train staff on the content of the Contingency Plan and contingency response program to make sure that you have a full understanding of the specific actions of the same and of the way in which the contingency response team will be organized.

All the staff of construction of the project should be clear about the following criteria:

- **Prevention:** Protect the environment and to the staff, using the best prevention procedures that are technically and economically feasible.
- All operations shall be conducted in an orderly and careful manner to prevent any incident. All personnel will receive appropriate training as the Training Plan.

Panama City, Republic of Panama, January 2014

**Detection:** the constant vigilance and adherence to prescribed procedures are

essential not only to prevent incidents, but also to ensure that any effect to the

system is detected immediately.

**SERMUL** 

**MANAGEMENT, S.A.** 

**Initiation of response actions:** The person(s) to detect the incident shall give

notice immediately to the responsible at the site, who, in turn ready to

contingency response team.

INDUSTRIAL SAFETY AND OCCUPATIONAL HEALTH PROGRAM

The occupational safety and health is an issue of vital importance to the company, the

same that must be shared by the different contractors and workers.

The activities of the project will take place observing and respecting the national and

local regulations, as well as the policies and regulations that for the effect.

For the sponsor and its contractors to reach its goal of protecting the health and safety of

workers shall communicate its policy to all employees and dependent workers and used

as the basis for its program of health and safety.

The policy establishes the desire to achieve a work place free of accidents through

compliance with all regulatory requirements, communicating the potential dangers to

their employees and other interested parties, and providing training and equipment

appropriate to their employees.

The policy also defines expectations with respect to employees and contractors by

making them responsible for protecting the health and safety of their own and their

colleagues.

Avenida Ricardo J. Alfaro, Century Tower Building, Floor 2, Office 201 Tel: (507) 395-4335; Fax: (507) 395-4336; Cel.: 6540-2344 E-Mail: sermulsa @cableonda.net



Panama City, Republic of Panama, January 2014

**Objective** 

Set the main guidelines for industrial safety and occupational health.

Activities

**Occupational Health** 

• The Company will ensure that all of their workers and contractors are medically

trained, with good health and medical conditions that may involve liability for

the company. In this respect, it must be carried out before the start of the

activities, a general physical examination to their employees and contracted staff

or outsourced.

The staff will participate in an introduction program (induction) courses on health and

safety, coordinated by staff responsible for the company. In these courses will be

developed both issues of a general nature as particular, specifically related to the work to

be performed. The topics will be the following:

Risk Factors

Safety equipment: objective and forms of use

Personal hygiene in the facilities and access roads.

Awareness about the environment and responsible behavior (treatment and

disposal of waste, handling of fuels, etc.)

First aid and familiarization with the procedures for the evacuation of the

wounded

Importance of the reporting and analysis of accidents and near-accidents

(potential accidents)

Environmental policies and standards of security.

• Workers' responsibilities with respect to the work clothes.

SERMUL MANAGEMENT, S.A. SERVICIOS MULTIPLES

Panama City, Republic of Panama, January 2014

The courses may be supported with audiovisual materials (videos, charts, handouts) and with discussions and demonstrations. The basic training will be supplemented with

additional courses in response to the deficiencies identified and/or to the responsibilities

assigned to different people.

**Industrial Safety** 

Conscious of the fact that the adequate treatment of safety aspects, as well as those

relating to health and the environment, supported by adequate training of staff worker,

the company will require the organization of safety meetings at different levels and

frequencies:

• Initial meetings, induction for new staff. These meetings will be held prior to the

start of the daily jobs and they are intended to provide the basic knowledge

needed to begin the activity.

Daily safety meetings. In the facilities will be developed daily safety meetings.

Its aim is to maintain a high level of awareness on aspects relating to security.

These meetings will consist in a session of about 10 minutes before the start of

the work of that day. A specific topic should be chosen and discussed.

Meetings of the affirmation of knowledge acquired or on specific topics, according to

responsibilities. The purpose of these meetings is to maintain and improve the knowledge

of the workers on issues of security, and include the participation in the testing of

training/emergency, first aid practices.

It will provide basic first aid training for the staff in such a way that the minor injuries

can be treated in a timely manner, until they get adequate medical attention.

Contractors will be required to provide your staff with personal protective equipment

such as:

Pants for protection

Avenida Ricardo J. Alfaro, Century Tower Building, Floor 2, Office 201

Tel: (507) 395-4335; Fax: (507) 395-4336; Cel.: 6540-2344 E-Mail: sermulsa @cableonda.net

SERMUL MANAGEMENT, S.A. " Environmental Impact Study (Category II): " Dredging and waste disposal Project on Telfers Area, Township of Cristóbal, district and province of Colón"

Panama City, Republic of Panama, January 2014

Helmets

Face Shields

• Welding lenses with the appropriate lens

Safety Boots

Leather gloves

Protectors

Respirators

Other Protective Equipment, such as breathing, gloves, safety harnesses or belts, clothing for the rain, should be used when the danger to which the worker is exposed to demand its use.

■ The contractors shall provide the equipment and tools in good working condition.

Contractors will be required to periodically run formal inspections of industrial

safety to all construction equipment and associated equipment.

**Type of Clothing:** work clothing should be appropriate for the same. You must use a shirt and pants or coveralls.

**Electrical equipment:** The subcontractors who are working around electrical equipment must take all the necessary precautions to ensure that the computer is disconnected while

you are working on or near the equipment.

**Accident reports** 

As for the environmental incidents, you must have a system to inform or report accidents.

The reports should not only document the situations of real accidents, but also situations of "near misses". The reports must be completed within a maximum of 24 hours of the incident and shall be completed within the following 8 days, with the research and

recommendations or corrective actions.

SERMUL

MANAGEMENT, S.A.

SERVICIOS MÚLTIPLES

" Environmental Impact Study (Category II): " Dredging and waste disposal Project on Telfers Area, Township of Cristóbal, district and province of Colón"

Panama City, Republic of Panama, January 2014

Any dangerous incidents involving personnel, equipment or facilities will be reported immediately and independently of the existence or not of personal injury or damage to the equipment.

Monthly or when merit will be presented a summary report of the compliance of safety standards and statistics on accidents. This will include statistics on cases which required medical treatment, lost-time incidents, the accumulated hours men work without any lost time incident, first aid cases, fatalities, near-accidents, audits and safety meetings.

# 10.10. Environmental Recovery Plan and abandonment.

The activities of installation, the Company must implement the following measures of environmental recovery post-construction:

- Remove any scrap of the area
- Removal of all solid waste
- Restoration of any fuel spill on the floor

There is a plan of abandonment for this project, however, before the operation of the project will be all project areas clean and free of debris that have been produced by the activities of the project.

# 10.11 Cost of Environmental Management.

In the table, and the table 10.1-2 10.1-1, estimate the costs incurred as a result of mitigation measures for the construction phase, as well as for the operation stage.

# 11. ECONOMIC ADJUSTMENT BY SOCIAL AND ENVIRONMENTAL EXTERNALITIES AND COST-BENEFIT ANALYSIS END

Panama City, Republic of Panama, January 2014

11.1 Monetary valuation of the environmental impact

The Monetary valuation

The monetary valuation indicates the value in terms of money, of the physical and

psychic obtained in the evaluation of environmental agents, for it is part of the

evaluation. The objective of the monetary valuation methods is to estimate the

variations of well-being, product of the changing patterns in the environment. The

assessment is a supplement to the assessment of environmental policy, since it is

necessary to quantify the physical units into monetary units, for the purpose of

homogenization and allowed to express calculations in economic terms. The

quantification methodology must follow certain guidelines framed by ethical and moral

principles.

These methods are applicable both to the valuation of environmental goods, and agents

as to the effects that give rise to certain external agents producing impacts on the

environment, being the main effect of pollution.

There is a classification according to the procedure in the valuation, separating the two

valuation methodologies: direct methods and indirect methods, which are detailed

below.

**Direct methods of monetary valuation** 

Direct methods are those that obtain the monetary value, of the provisions to pay for an

environmental good or of the request for compensation that asks for a man compared to

the condition of their environment, by an external agent. It does not make comparisons

with the physical drives, takes place in real markets and also within hypothetical

markets, through simulations and direct surveys on those affected.

Page 159

Avenida Ricardo J. Alfaro, Century Tower Building, Floor 2, Office 201 Tel: (507) 395-4335; Fax: (507) 395-4336; Cel.: 6540-2344 E-Mail: sermulsa @cableonda.net

SERMUL
MANAGEMENT, S.A.
SERVICIOS MÚLTIPLES

Panama City, Republic of Panama, January 2014

Certain features on the environmental impact, such as for example, the location of the phenomenon, the time duration, the amount of affected, etc. impeding the use of the market as a source of information, it is necessary to ask those involved (through surveys and test) about the changes that they expect (ex ante), or by the changes

already produced (ex post), in regard to their well-being and quality of life.

Indirect methods of monetary valuation

Indirect methods employ a structure in which the relationship "dose effect", where it is determined physical values for pollution, and then proceed to make a monetary valuation. These methods allow you to estimate the value of the effects of the impacts

on the health and comfort of the human being and the other living beings, as well as of

the abiotic factors and the depreciation of the real material processed by the human

being.

The main and most common indirect methods are explained below:

Method of prevention costs (avoided costs): This procedure is based on the assumption

that the costs of prevention of environmental damage are borne by society as a whole,

which provides an indicator of the value of the well-reviewed. The reliability of this

method is affected because the costs of prevention of environmental damage depend on

individual appraisals or social awareness of the society, negotiating capacity of

budgetary issues, groups, etc.

Method on the basis of damage: it consists in the evaluation of the overall physical

damages caused by a particular agent; the translation in monetary terms is carried out to

assess the cost of losses in material resources (destruction of homes, destruction of

facilities, furniture, and other material damage), using the market price. It also takes

into account the costs produced by diseases (medicines, hospital treatment) and

inability to work.

SERMUL MANAGEMENT, S.A. SERVICIOS MÚLTIPLES " Environmental Impact Study (Category II): " Dredging and waste disposal Project on Telfers Area, Township of Cristóbal, district and province of Colón"

Panama City, Republic of Panama , January 2014

The present project's Environmental Impact Study indicates that the main impacts are related to the impairment of the quality of the air, and the affectation of soils. The economic value of the project's impact would be given by the costs incurred by the change in the quantity and quality of these resources on the welfare of the population would be given by its relationship with the production of private goods that have a market.

Therefore, to determine a monetary value of the impact it is necessary, first, to know how affects the change in the quality of these natural resources to the community and to the ecology. However, such environmental impacts are often difficult to quantify since they do not have an expression in the markets given their characteristics of public goods, are not normally associated with goods or services that have prices recognizable. Added to this, there is an additional problem: when the environmental impacts, if they could be effectively quantified, the allocation of monetary values is usually complex, unreliable, and sensitive to economic conditions.

Page 161

Despite these difficulties, the concept of 'environment' has become a strategic sense given the tendency to achieve sustainable development, which considers the internalization of the 'externalities', that is to say, the recognition that natural resources have a monetary value that must be borne by those who use or degrade. Therefore, in the field of economy of projects, there is a concern to consider other costs and benefits other than the traditional ones, as there are increasing demands of regulation, and the population affected by an investment project is concerned at the potential welfare losses, private property, and loss in the quality of the environment.

As a way of internalizing environmental and social costs of the project, proposes to the company allocate financial resources (as part of their operating costs) for monitoring changes in the quality and quantity of air, and soil (See Plan of monitoring, control and surveillance) conservation and restoration in the project environment, pending the

province of Colón"

Panama City, Republic of Panama, January 2014

availability of information to estimate the economic value of the environmental impacts

of a more precise way using some proven methodologies.

Value of the environmental impact on the welfare of the population

The environment and natural resources they share three characteristics: generate

externalities, public goods and common pool resources. Because of this the market

system does not provide any information with respect to the value of the same, which

leads to be considered free, to their use and consumption have no cost and consequently

to the occurrence of the exploitation.

**SERMUL** 

MANAGEMENT, S.A.

Economically value the environment means having an indicator of its importance in the

well-being of society, to compare it with other components of the same. In reality, what

we value is the change in the welfare for society resulting from changes in the availability

and quality of the environment or natural resources, using as an indicator the money,

which helps to weigh one thing with another as a common denominator. This problem

may arise through the maximization of the utility function of the consumer, as follows:

Max U(A) s. a. I - P\*A

Where, U is the utility of the individual, I is your income. A and P are vectors of goods

and prices respectively.

To resolve this problem allows us to obtain the normal demand curves of the consumer

goods (including the environmental good) and consequently the consumer surplus that is

a monetary expression of the change in the welfare of the individual resulting from a

change in the availability or quality of an environmental good or service.

Value of the Environmental Impact on the Ecosystem

Avenida Ricardo J. Alfaro, Century Tower Building, Floor 2, Office 201 Tel: (507) 395-4335; Fax: (507) 395-4336; Cel.: 6540-2344 E-Mail: sermulsa @cableonda.net



Panama City, Republic of Panama, January 2014

The value of the project's impact on the ecosystem is more difficult to determine. Many people believe that there is something that you can call the intrinsic value of the resources, environmental goods and services. These have a value "in itself", values that do not match the values for the human species, values that are not manifested only because individuals have preferences for them. The economy of the environment currently accepts that both possibilities exist, and that the recovery involves two issues: the value of the preferences of the public in favor or against the changes in the economic value environmental quality (), and the value that exists inherently to the "interior" of the resources of the environment (value).

The answer is that both values are legitimate, and both are relevant to the decision-making process. The decisions on the sole basis of economic values, does not adequately reflect the process that occurs in the real world; nor is appropriate when it is obvious that the agents involved in the development have multiple objectives, and not just the economic.

Page 163

### **Economic Analysis of the Environmental Impacts of the Project**

At the time of analyzing situations involving environmental problems, it is of the utmost importance the "Theory of externalities". An externality is defined as any action performed by an individual (producer or consumer) that influence the well-being of another. For example, the emission of pollutants into the air by an industry can lead to respiratory diseases for the population. Another aspect of an externality or environmental impact is the idea that the environmental risk can be transferred through time and space through the election of the strategies of reduction of pollution.

The environmental impacts caused by the development of projects, usually, can be positive and negative. The magnitude of these impacts depends on its participation in the Net Present Value and the effect of this on the internal rate of return of the project. For that reason, the concern of governments and international agencies for the issue of

SERMUL MANAGEMENT, S.A. " Environmental Impact Study (Category II): " Dredging and waste disposal Project on Telfers Area, Township of Cristóbal, district and province of Colón"

Panama City, Republic of Panama, January 2014

externalities, suggests the economic valuation of the environmental variable in the

analysis of the environmental impact of the projects.

As we have already seen, the economic evaluation of environmental impacts generated by a project, it is not always easy to implement because of the complexity of the impacts

generated or by the lack of information to assess such impacts, or by the same uncertainty

about the true dimension of environmental changes caused by the project over time.

Once estimated the economic value of each environmental impact, the use of a

conventional methodology as the Cost-Benefit Analysis, allows you to record and to

estimate all the effects (including environmental costs in terms of costs and benefits) that

can generate a particular project. This methodology allows to verify the degree of

profitability of the project through the estimation of indicators such as net present value

and internal rate of return. In this way, the project's financial analyst, you can evaluate the

extent to which they can invest in protection of the environment without losing the return

on investment.

11.2. Monetary valuation of the social externalities.

This point does not apply to the study of Environmental Impact Category II.

11.3. Calculations of the VAN.

This point does not apply to the study of Environmental Impact Category II.

12. TEAM OF PROFESSIONALS AND FUNCTIONS

12.1. Duly notarized signatures.

Below are the signatures of the participating professionals duly notarized (See Annex 8).

Avenida Ricardo J. Alfaro, Century Tower Building, Floor 2, Office 201 Tel: (507) 395-4335; Fax: (507) 395-4336; Cel.: 6540-2344 E-Mail: sermulsa @cableonda.net

Panama City, Republic of Panama , January 2014

## 12.1.2. Record number of consultants

14.1.4. 1	12.1.2. Record number of consultants							
	Name of the Professional	No. of registration in ANAM	No. of cédula	Profession / Topics				
1.	Dagmar M. Henriquez C.	IAR-068-2000	6-57-2592	Coordinator of the EsIA Biologist Description of the project's area of influence. Identification of the environmental impacts PMA.				
2.	Elio Alvarez	IAR-003-00	9-125-379	Consultant Partner Support Forest Engineer Executive Summary Project Description Identification of the environmental impacts PMA.				
3.	Diana Arauz	IAR-147-00	4-174-766	Consultant Partner Support Oceanologist Engineer Base Line, Identification of the environmental impacts PMA				
4.	Edgardo Muñoz	IRC-010-04	8-207-1518	Consultant Partner Support Biologist Base Line, Identification of the environmental impacts PMA				
5.	Jamilet Pardo	Support Staff	8-720-2425	Consultant Partner Support Socio-economic component Identification of social impacts				
6.	Raul Martinez	Support Staff	8-229-2175	Professional Geographer GIS Specialist Drafting and verification of				



Panama City, Republic of Panama, January 2014

Name of the Professional	No. of registration in ANAM	No. of cédula	Profession / Topics
			Geographic coordinates

## 13. CONCLUSIONS AND RECOMMENDATIONS

## **Conclusions**

- Must be met with the methodology established in this EsIA and in accordance with the existing security standards that apply in coordination with the competent authorities.
- The proposed project could be developed with a minimum of pollution, if you follow the recommended mitigation measures.

• The project has a great acceptance on the part of the community.

#### Recommendations

- It is mandatory compliance of proposed mitigation measures, as well as
  monitoring of the environmental variable. Once the EsIA is approved and issued
  the resolution on the part of the ANAM, the developer has the obligation to
  comply with the provisions of the same.
- It is the responsibility of the promoter of the project stay in coordination and communication with the ANAM and all institutions involved in the activity. Any change, event or situation is not expected to be present during the execution of the



Panama City, Republic of Panama, January 2014

project, must be communicated immediately to the ANAM or to the institution competent in the subject.

- The project sponsor should be seen in the contract with the manufacturer(s) of the work all the responsibility that this (these) has have) with respect to the implementation of the mitigation measures recommended in the study.
- A copy of the EsIA, once it is approved, it must remain in the project area at the
  disposal of the contractor, who is responsible for complying with the
  commitments made in the environmental issue. Must be the base document of
  consultation before any action or situation that is present.
- It is important that the institutions involved with the monitoring of compliance with the recommended mitigation measures comply with their obligation and commitment.

Page 167

 For all of the above raised and the content of the document submitted, we recommend the adoption of the EsIA, Category II submitted. Panama City, Republic of Panama , January 2014

# 14. Bibliography

- 1. Analysis of tides, currents, waves, and dispersion of the plume of sediment on the site of dredging and disposal (Bay).
- 2. Analysis of tides, currents, waves, and dispersion of the plume of sediment on the site of dredging and disposal (Lemon).
- 3. Bernal, G.; Poveda, G.; Roldán, P. and C. Andrade. (2006). Patterns of variability of sea surface temperatures in the Colombian Caribbean coast. Rev. Acad.Colomb. Cienc., 115(30): 195-208.
- 4. CITES, 1996. Appendices I, II and III, to the Convention on International Trade in Endangered Species of Wild Fauna and Flora.
- 5. The Comptroller General of the Republic, Statistics and Census. 2001. Panama in figures.
- 6. The Comptroller General of the Republic. 2000. National censuses of population, VI. Directorate of Statistics and Censuses.
- 7. Fudis, Sustainable Development. 2006. Local Diagnostic and Statistics
- 8. Management of Hydrometeorology and Studies of ETESA. 2003. Data from weather stations of Panama (Graphs of daily temperature and precipitation).
- 9. Holdridge, L. R. 1996. Ecology based on areas of life. IICA, San José, Costa Rica. 216 pages.
- 10. National Geographic Institute "Tommy". 1988. National Atlas of the Republic of Panama.
- 11. Kwiecinski, B. D'Croz L. 1994 Scientia- Panama, vol. 2. Values that are obtained from the ratio of the amplitudes of four of the main harmonic constants of a port and that determine the regime or type of tide that corresponds (K1 + O1)/( M2+S2).
- 12. Law 23 of 23 January 1967, which protect certain species that are in serious threat of extinction.
- 13. Martinez Alier and Klaus Schlupmann. <u>"The Ecology and the Economy"</u>. The Economic Culture Fund, Mexico, 1991

Panama City, Republic of Panama, January 2014

- 14. Mendez, E. 1970. The main wild mammals of Panama. The Gorgas Memorial Laboratory, Panama, 282 pp.
- 15. Naval Oceanographic Office. 1963. Atlas of Nautical Charts of pilots, waters of Central America and the South Atlantic Ocean, United States of North America. 53p.
- 16. Perelló Sivera, John. <u>Environmental economics". U. IN ALICANTE, Spain,</u> 1996
  - 17. Peter Singer. "Compendium of Ethics". ALIANZA EDITORIAL, Spain, 1995
  - 18. R. Whittaker. "Communities and Ecosystems". McMILLAN, New York, 1978
  - 19. DGNTI-COPANIT Technical Regulation 35-2000. Discharges of liquid effluents directly to bodies and masses of surface water and groundwater.
  - 20. DGNTI-COPANIT Technical Regulation 39-2000. Discharges of liquid effluents directly to wastewater collection systems.

15. Annexes

- 1. The company's general promoter of the project. Photocopy of the identity card/passport of the legal representative (notarized). Certificate of good standing and dignitary of the original company in the public registry. Writing of the Company.
- 2. The regional project location maps, topographic and vegetation cover
- 3. Analysis of tidal currents and waves Lemon Bay
- 4. Lease and Investment, Resolutions Cabinet No. 2, of 19 January 2010.
- 5. Surveys
- 6. Lab Results
- 7. Photos of the project area
- 8. Notarized signatures of the Professionals